

# Landbird Monitoring in the Southern Plains Network 2011 Annual Report

Natural Resource Technical Report NPS/SOPN/NRTR—2012/522







# Landbird Monitoring in the Southern Plains Network

### 2011 Annual Report

Natural Resource Technical Report NPS/SOPN/NRTR—2012/522

#### **Authors**

Ross Lock Rocky Mountain Bird Observatory 230 Cherry Street, Suite 150 Fort Collins, Colorado 80521

Robert E. Bennetts National Park Service Southern Plains Network Capulin Volcano National Monument PO Box 40 Des Moines, New Mexico 88418

Heidi Sosinski National Park Service Southern Plains Network PO Box 329 Johnson City, Texas 78636

#### **Editing**

Patricia Valentine-Darby University of West Florida Department of Biology 11000 University Parkway Pensacola, Florida 32514

January 2012

U.S. Department of the Interior National Park Service Natural Resource Stewardship and Science Fort Collins, Colorado The National Park Service, Natural Resource Stewardship and Science office in Fort Collins, Colorado publishes a range of reports that address natural resource topics of interest and applicability to a broad audience in the National Park Service and others in natural resource management, including scientists, conservation and environmental constituencies, and the public.

The Natural Resource Technical Report Series is used to disseminate results of scientific studies in the physical, biological, and social sciences for both the advancement of science and the achievement of the National Park Service mission. The series provides contributors with a forum for displaying comprehensive data that are often deleted from journals because of page limitations.

All manuscripts in the series receive the appropriate level of peer review to ensure that the information is scientifically credible, technically accurate, appropriately written for the intended audience, and designed and published in a professional manner. Data in this report were collected and analyzed using methods based on established, peer-reviewed protocols and were analyzed and interpreted within the guidelines of the protocols.

Views, statements, findings, conclusions, recommendations, and data in this report do not necessarily reflect views and policies of the National Park Service, U.S. Department of the Interior. Mention of trade names or commercial products does not constitute endorsement or recommendation for use by the U.S. Government.

This report is available from the Southern Plains Network website, http://www.nature.nps.gov/im/units/SOPN, as well as at the Natural Resource Publications Management web site, http://www.nature.nps.gov/publications/NRPM.

Please cite this publication as:

Lock, R., R. E. Bennetts, and H. Sosinski. 2012. Landbird monitoring in the Southern Plains Network: 2011 annual report. Natural Resource Technical Report NPS/SOPN/NRTR—2012/522. National Park Service, Fort Collins, Colorado.

### **Contents**

A	Acronyms	xi
E	xecutive Summary	xiii
1	Introduction	
	1.1 Background	
	1.2 Program Goals and Objectives	2
2	? Methods	3
	2.1 Methods	3
	2.2 Bird Surveys	4
	2.3 Additional Monitoring to Augment Bird Sampling	5
	2.4 Reporting	6
	2.5 Accessing the Data	6
3	Results and Discussion	7
	3.1 Bent's Old Fort National Historic Site	
	3.2 Capulin Volcano National Monument	23
	3.3 Chickasaw National Recreation Area	27
	3.4 Fort Larned National Historic Site	33
	3.5 Fort Union National Monument	37
	3.6 Lake Meredith National Recreation Area	40
	3.7 Lyndon B. Johnson National Historical Park	47
	3.8 Pecos National Historical Park	
	3.9 Sand Creek Massacre National Historic Site	56
	3.10 Washita Battlefield National Historic Site	60
4	Literature Cited	63

# **Figures**

Figure 2.1.2. Dates when sampling was conducted in SOPN parks, 2011	4
Figure 2.2. Distance sampling works by estimating a detection profile (graph) as a function of distance from which either individual or groups of birds are observed from the transect	5
Figure 3.1.1. Point locations targeted for annual sampling at Bent's Old Fort NHS	. 20
Figure 3.2.1. Point locations targeted for annual sampling at Capulin Volcano NM	. 24
Figure 3.3.1-1. Bird sampling areas at Chickasaw NRA	. 28
Figure 3.3.1-2. Point locations targeted for annual sampling at Chickasaw NRA, North Hunting/Wes Hunting	
Figure 3.3.1-3. Point locations targeted for annual sampling at Chickasaw NRA, Five Lakes	.30
Figure 3.4.1. Point locations targeted for annual sampling at Fort Larned NHS	.34
Figure 3.5.1. Point locations targeted for annual sampling at Fort Union NM	.38
Figure 3.6.1-1. Bird sampling areas at Lake Meredith NRA	.41
Figure 3.6.1-2. Point locations targeted for annual sampling at Lake Meredith NRA, Upland Grass/ Honey Mesquite	. 42
Figure 3.6.1-3. Point locations targeted for annual sampling at Lake Meredith NRA, Pernnial Bottomland	43
Figure 3.6.1-4. Point locations targeted for annual sampling at Lake Meredith NRA, Cottonwood	. 44
Figure 3.7.1-1. Bird sampling areas at Lyndon B. Johnson NHP	.48
Figure 3.7.1-2. Point locations targeted for annual sampling at Lyndon B. Johnson NHP, Ranch	. 49
Figure 3.7.1-3. Point locations targeted for annual sampling at Lyndon B. Johnson NHP, Back 40/ Restoration	. 50
Figure 3.8.1. Point locations targeted for annual sampling at Pecos NHP	. 53
Figure 3.9.1. Point locations targeted for annual sampling at Sand Creek Massacre NHS	. 57
Figure 3.10.1. Point locations targeted for annual sampling at Washita Battlefield NHS	. 61

# **Tables**

Table 1.1-1. Parks in the Southern Plains Inventory and Monitoring Network (SOPN)1
Table 2.1.1-1. Habitat classes and types by park3
Table 2.1.1-2. Number of transects of each habitat class surveyed in each SOPN park unit, 20113
Table 3-1. The number of point visits (# of unique points multiplied by # of visits) and individual
birds counted in each habitat class at each SOPN park, 20117
Table 3-2. Number of species observed in each habitat class (grassland, pinyon-juniper woodland,
and riparian) at each park, 20117
Table 3-3. Total number of individual birds observed of each species during surveys in all
SOPN parks, 20118
Table 3-4. Parks where each species was detected, April through July 201110
Table 3.1.1. Habitat type, number of points, and sampling dates for each transect or grid at
Bent's Old Fort NHS, 201119
Table 3.1.2 Number of birds detected of each species counted in each habitat class, Bent's Old
Fort NHS, 201121
Table 3.2.1. Habitat type, number of points, and sampling dates for each transect or grid at
Capulin Volcano NM, 201123
Table 3.2.2. Number of birds detected of each species in each habitat class, Capulin Volcano
NM, 201125
Table 3.3.1. Habitat type, number of points, and sampling dates for each transect or grid at
Chickasaw NRA, 201127
Table 3.3.2. Number of birds detected of each species in each habitat class, Chickasaw NRA, 201131
Table 3.4.1. Habitat type, number of points, and sampling dates for each transect or grid at
Fort Larned NHS, 201133
Table 3.4.2. Number of birds detected of each species in each habitat class, Fort Larned NHS, 201135
Table 3.5.1. Habitat type, number of points, and sampling dates for each transect or grid at
Fort Union NM, 201137
Table 3.5.2. Number of birds detected of each species in each habitat class, Fort Union NM, 2011 39
Table 3.6.1. Habitat type, number of points, and sampling dates for each transect or grid at
Lake Meredith NRA, 201140
Table 3.6.2. Number of birds detected of each species in each habitat class, Lake Meredith NRA,
201145
Table 3.7.1. Habitat type, number of points, and sampling dates for each transect or grid at
Lyndon B. Johnson NHP, 201147
Table 3.7.2. Number of birds detected of each species in each habitat class, Lyndon B. Johnson
NHP, 201151
Table 3.8.1. Habitat type, number of points, and sampling dates for each transect or grid at
Pecos NHP, 201152
Table 3.8.2. Number of birds detected of each species in each habitat class, Pecos NHP, 201154

Table 3.9.1. Habitat type, number of points, and sampling dates for each transect or grid at	
Sand Creek Massacre NHS, 2011	56
Table 3.9.2. Number of birds detected of each species in each habitat class, Sand Creek Massacre	
NHS, 2011	58
Table 3.10.1. Habitat type, number of points, and sampling dates for each transect or grid	
at Washita Battlefield NHS, 2011	60
Table 3.10.2. Number of birds detected of each species in each habitat class, Washita Battlefield	
NHS, 2011	62

# **Photos**

Burrowing owls (Athene cunicularia) were observed at the prairie dog colony at Bent's Old Fort	
NHS in 2011	.19
The first verified observation of a western bluebird (Sialia mexicana) at Capulin Volcano NM	
was recorded in 2011.	23
The yellow warbler (Dendroica petechia) was one of eight warbler species detected at Chickasaw	
NRA in 2011	27
The white-breasted nuthatch (Sitta carolinensis) was one of four new species at Fort Larned NHS	
in 2011	.33
Western meadowlark (Sturnella neglecta) was the most commonly detected species at Fort Union	
NM in 2011	37
Cassin's sparrow (Peucaea cassinii) was the most commonly detected species at Lake Meredith	
NRA in 2011	40
Lark sparrow (Chondestes grammacus) was one of the more commonly detected species at Lyndon	
B. Johnson NHP in 2011.	47
Pinyon jay (Gymnorhinus cyanocephalus) was one of the most commonly counted species at	
Pecos NHP in 2011.	52
Horned lark (Eremophila alpestris) was a common species at Sand Creek Massacre NHS in 2011	56
Dickcissel (Spiza americana), the most commonly counted species at Washita Battlefield NHS in	
2011	60

### **Acronyms**

BEOL Bent's Old Fort National Historic Site
CAVO Capulin Volcano National Monument
CHIC Chickasaw National Recreation Area
FOLS Fort Larned National Historic Site
FOUN Fort Union National Monument

LAMR Lake Meredith National Recreation Area
LYJO Lyndon B. Johnson National Historical Park

NHP national historical park
NHS national historic site
NM national monument

NP national park

NPS National Park Service

PECO Pecos National Historical Park
RMBO Rocky Mountain Bird Observatory

SAND Sand Creek Massacre National Historic Site

SOPN Southern Plains Inventory & Monitoring Network

WABA Washita Battlefield National Historic Site

### **Executive Summary**

In 2011, landbirds were surveyed within all of the Southern Plains Inventory & Monitoring Network (SOPN) parks. However, Alibates Flint Quarries National Monument (NM) and Lake Meredith National Recreation Area (NRA) were treated as one park unit, and no sampling was specifically conducted at Alibates Flint Quarries NM. Sample points were located along a transect for linear features (e.g., most riparian habitats) or a grid for areal features. A total of 34 transects or grids were surveyed in 2011. Survey efforts were focused on the breeding season, when increased territorial behavior by songbirds results in higher detection rates and greater sampling efficiency. The window of primary breeding and, therefore, sampling, was from April through early July, with adjustments made for individual park visits based on latitude and elevation. We used point-transect surveys to estimate and monitor landbird population parameters. Surveys were conducted three times for each transect or grid to facilitate estimates of occupancy, which rely on an encounter-history matrix derived from repeated visits, rather than a detection function to account for detectability. Note, however, that for four parks, some points may have been sampled fewer than three times, or not all of the points were sampled, due to logistical contstraints during sampling.

There were a total of 1,552 point visits (the number of unique points multiplied by the number of visits) on the 34 transects or grids. Of these, 1,140 were point visits in grassland habitats (including 33 point visits in pinyon-juniper woodland habitat) and 412 were point visits in riparian habitats. We recorded a total of 12,528 individual birds of 164 species on our points, with an additional 422 individual birds detected as flyovers. Chickasaw NRA had the highest number of birds counted (n = 3,709). Lyndon B. Johnson National Historical Park (NHP) had the lowest number of birds detected (n = 466). We observed the greatest number of species at Chickasaw NRA (n = 85) and the fewest at Lyndon B. Johnson NHP (n = 32). Species richness and community composition varied widely among the parks surveyed. The number of individuals or species detected is influenced not only by the number of points, but also by the size and diversity of available habitats. Western meadowlark was the most commonly detected species within the SOPN (n = 1,155). Three species (brown-headed cowbird, western kingbird, and mourning dove) were detected at all SOPN parks. Eight species were detected only once during surveys, and a number of others were detected only a few times. New species, previously unverified in a given park, were recorded for seven parks, with eight new species (including four species passing through on migration) recorded for Chickasaw NRA.

No changes were made to the protocol in 2011. The Rocky Mountain Bird Observatory (RMBO), our primary cooperator for this project, manages the network's bird monitoring data. Other networks using RMBO also use this service and have found it to be efficient and effective. This enables SOPN data to be in the same database as those of several other networks and organizations, which in turn allows for a more comprehensive regional assessment.

### 1 Introduction

### 1.1 Background

The mission of the National Park Service (NPS) is to manage park resources "unimpaired for future generations." Protecting and managing some of our nation's most significant natural resources requires basic knowledge of the condition of ecosystems and species that occur in national parks. In order to better meet this mission, the Inventory & Monitoring (I&M) Program was established to determine status and trends in ecological resources (NPS 1992). Established in 2002, the Southern Plains Inventory & Monitoring Network (SOPN) includes 11 parks in southeastern Colorado, Kansas, New Mexico, Oklahoma, and Texas (Table 1.1-1). The SOPN consists of mostly mixed- and shortgrass ecosystems. It is bordered on the east by tallgrass prairie, and on the west by the forested systems of the Rocky Mountains (NPS, SOPN 2008).

Monitoring changes in landbird population and community parameters can be an important element of a comprehensive, long-term monitoring program, such as that being implemented for the SOPN parks. Landbirds are a conspicuous component of many ecosystems and have high body temperatures, rapid metabolisms, and occupy high trophic levels. As such, changes in landbird populations may be indicators of changes in the biotic or abiotic components of the environment upon which they depend (Canterbury et al. 2000; Bryce et al. 2002). Relative to other vertebrates, landbirds

are also highly detectable and can be efficiently surveyed with the use of numerous standardized methods (Bibby et al. 2000; Buckland et al. 2001).

Birds select habitat based on the presence of behavioral cues triggered by the environment (Hutto 1985; Alcock 2005). In some environments, however, especially those that vary unpredictably, habitat may not be saturated and changes in resources may not always be tracked by changes in animal populations (Wiens 1985). In these situations, relating changes in bird populations to environmental features can be complex, especially when confounded by time lags that are characteristic of site-tenacious bird species. Additional complications occur if birds respond more sensitively to environmental change than we can detect and when cyclical environmental changes result in erratic changes in population size that are ultimately inconsequential. However, the utility of monitoring landbirds is strengthened by concurrent monitoring of a broad suite of environmental parameters (Dale and Beyeler 2001) that may assist with elucidating changes in the bird community to other environmental factors. Such a broad-based approach is now being undertaken by the SODN (NPS 2008) and other broad-based monitoring approaches (e.g., Ringold et al. 1996; Stevens and Gold 2003; Barrows et al. 2005).

Perhaps the most compelling reason to monitor landbird communities is that birds themselves are

Table 1.1-1. Parks in the Southern Plains Inventor	v & Monitoring Network (SOPN)
iable 1.1-1. I alks ill the southern I lams illventor	V & INDITIONING NECESSOR (30) IV

Park	Park Acronymn	Area (Acres)	Acres (Hectares)
Alibates Flint Quarries National Monument	ALFL	1,371	555
Bent's Old Fort National Historic Site	BEOL	799	323
Capulin Volcano National Monument	CAVO	793	321
Chicasaw National Recreation Area	CHIC	9,889	4,002
Fort Larned National Historic Site	FOLS	718	291
Fort Union National Monument	FOUN	721	292
Lake Meredith National Recreation Area	LAMR	46,349	18,757
Lyndon B. Johnson National Historical Park	LYJO	674	273
Pecos National Historical Park	PECO	6,670	2,699
Sand Creek Massacre National Historic Site	SAND	2,400	971
Washita Battlefield National Historic Site	WABA	326	132

inherently valuable. The high aesthetic and spiritual values that humans place on native wildlife is acknowledged in the agency's Organic Act: "to conserve . . . the wild life therein . . . unimpaired for the enjoyment of future generations." Birdwatching, in particular, is a popular, longstanding recreational pastime in the U.S., and it forms the basis of a large and sustainable industry (Sekercioglu 2002).

The SOPN began monitoring birds in 2009; this effort is now part of a collaboration among the Southern Plains, Sonoran Desert, and Chihuahuan Desert networks.

### 1.2 Program Goals and Objectives

The overall goal of the SOPN landbird monitoring program is to detect biologically significant changes in population parameters over time. This collaborative program is intended to maximize the strength of inferences within the context of finite resources. The monitoring design is a multitiered, flexible framework that will enable efficient estimation and monitoring of population parameters, periodic evaluation of assumptions, and the opportunity for adaptation to meet additional needs.

We have selected three primary monitoring objectives, described below, that are complementary and together provide a comprehensive assessment of changing bird populations and communities. Although we have selected these objectives, it is neither practical nor useful to conduct comprehensive analyses for each objective on an annual basis. Instead, we will provide annual basic data summaries and, once every five years, a comprehensive synthesis report that will go into much greater depth, including analyses for all objectives and interpretations in a broader ecological context.

#### 1.2.1 Objective 1: Occupancy

We will estimate the proportion of points occupied for most species in most parks. Occupancy is a measure of presence or absence of a species in space that indicates changes in the distribution of a species when evaluated across time. Recent advancements in occupancy theory and modeling have provided sound justification of its application in monitoring programs (MacKenzie et al. 2003; Field et al. 2005; MacKenzie et al. 2006).

# 1.2.2 Objective 2: Bird species richness and composition

We will estimate parameters related to community dynamics, particularly species richness and species composition. Monitoring the richness and composition of native communities of concern, and the changes occurring within and among these communities, provides a valuable complement to population-based parameters. Species richness data are essential to understanding the effects of changing landscapes on native biodiversity. Species composition helps us to understand the effects of management and other changes by assessing which species are or are not responding to changes in the environment.

#### 1.2.3 Objective 3: Density (when feasible)

We will estimate density of the most-common species using the point-transect distance-sampling method at fixed points and subsequent analyses using the Distance program (Thomas et al. 2005). Provided that assumptions are reasonably met, distance-sampling methods allow researchers to model a detection function that adjusts for imperfect detectability and is a robust, widely accepted method for estimating landbird abundance (Buckland et al. 2001). With reasonable effort, we will likely only be able to estimate density annually for the most-common species in larger parks.

### 2 Methods

### 2.1 Methods

### 2.1.1 Sampling design

The details of our sampling design and field methods are presented in Powell et al. (2007) and Bennetts et al. (2012, in review). Our intention for monitoring landbirds extends beyond the birds themselves, and includes a broader vision of landbirds as indicators of the ecosystems they inhabit. This dual purpose influences our sampling design, especially in light of our funding and logistical limitations. In some cases, trade-offs have been made to accommodate particular habitat types or park resources that are considered particularly important to a given park.

We sampled primarily in two habitat classes: grassland and riparian, which are the dominant vegetation communities with the SOPN. One pinyon-juniper woodland transect at Capulin Volcano National Monument (NM) was also sampled, however, because the area had been targeted to become grassland; that management strategy may no longer be planned. Within the broad habitat classes, there is considerable variation; SOPN parks can be further stratified into six more specific habitat types (Table 2.1.1-1, -2).

Table 2.1.1-2. Number of transects of each habitat class surveyed in each SOPN park unit, 2011

Park unit	Grassland	PJ Woodland <sup>1</sup>	Riparian
BEOL	4		1
CAVO	1	1	
CHIC	4		
FOLS	2		1
FOUN	3		
LAMR	2		2
LYJO	1		1
PECO	4		2
SAND	2		1
WABA	2		

<sup>1</sup>Some pinyon-juniper woodlands that were targeted for conversion to grassland prior to 2010 sampling were surveyed.

In 2011, we surveyed landbirds within all of the SOPN park units (Lake Meredith National Recreation Area [NRA] and Alibates Flint Quarries NM were treated as one park unit, and no sampling was specifically done at Alibates Flint Quarries NM). Sample points were located along a transect for linear features (e.g., most riparian habitats) or a grid for area features. Note that in Chapter 3 we may use the terms "transect" and

Table 2.1.1-1. Ha	abitat classes and types b	oy park
Habitat classes	Habitat types	Parks
Grassland	Shortgrass prairie	<ul><li>BEOL</li><li>CAVO</li><li>FOUN</li><li>PECO</li><li>SAND</li></ul>
Grassland	Upland grassland	<ul><li>CHIC</li><li>FOLS</li><li>LAMR</li><li>LYJO</li><li>WABA</li></ul>
Woodland	Pinyon-juniper	• CAVO
Riparian	Bottomland grassland	<ul><li>LAMR</li><li>LYJO</li><li>WABA</li></ul>
Riparian	Cottonwood bottom	<ul><li>BEOL</li><li>LAMR</li><li>PECO</li><li>SAND</li></ul>
Riparian	Riparian woodland	<ul><li>FOLS</li></ul>

"grid" interchangeably. A total of 34 transects or grids were surveyed in 2011 (Table 2.1.1-2). In most parks, we used sites selected with methodology outlined in Powell et al. (2007).

#### 2.1.2 Seasonal timing of surveys

During the breeding season, increased territorial behavior by songbirds results in higher detection rates and greater sampling efficiency. Additionally, occupancy estimates assume that a bird detected is present for the entire period being surveyed. Thus, our surveys were focused on the primary breeding season in order to account for the greatest number of species in each park, recognizing that some species (e.g., migrants) may not have been adequately surveyed because of this restricted window. Although migrants are certainly an important component of bird communities, their presence can be highly variable and substantially influenced by external factors. Focusing on the breeding population is expected to provide the most reliable information about changes in bird populations related to changes in condition of SOPN parks.

The timing of breeding varies among species and depends on a number of factors, including latitude and elevation. The window of primary breeding and sampling was from April through early July, with adjustments, as described above, for individual park visits based on latitude and elevation (Figure 2.1.2).

### 2.2 Bird Surveys

We used point-transect surveys to estimate and monitor landbird population parameters (Buckland et al. 2001). The point-transect approach evolved from the variable circular plot approach (Reynolds et al. 1980) and distance sampling of line transects (Burnham et al. 1980), where points are considered as a transect with zero distance (Buckland et al. 2001). For density estimates, the method involves estimating the linear distance to individual birds while standing for a predetermined period of time at a fixed point in space (Figure 2.2). For groups of birds, we estimated the distance to the group and the number of birds in the group. Estimating the distance to each bird allows the observer to approximate density via a species-specific detection function that accounts




Figure 2.1.2. Dates when sampling was conducted in SOPN parks, 2011.

for variation in detectability due to surveyor, environmental, or weather-related factors (Buckland et al. 2001; Diefenbach et al. 2003).

All birds detected at a given point were recorded. After counts were completed, observers used a handheld GPS (Global Positioning System) unit to locate successive survey points. While walking between points, observers recorded species previously unconfirmed in a particular park.

Surveys were conducted three times for each transect or grid to facilitate occupancy estimates, which rely on an encounter-history matrix derived from repeated visits, rather than a detection function to account for detectability. Note that in 2011 at some of the parks, logistical constraints led to some points being visited fewer than three times. Also note that in the report we use the terms "points" and "point visits." "Points" are the unique sampling points on transects or grids, while "point visits" are the number of unique points multiplied by the number of visits.

We spent six minutes at each point along the transect or grid and used a rangefinder to estimate the linear distance to each bird or group detected. Six minute counts are consistent with region wide bird monitoring efforts being conducted by Rocky Mountain Bird Observatory (RMBO) and its partners.

### 2.3 Additional Monitoring to Augment Bird Sampling

It is well known that landbird populations are particularly influenced by changes in vegetation structure and composition (Holmes and Sherry 2001; Krueper et al. 2003). Considering environmental data, such as vegetation, will allow us to aggregate (i.e., to stratify, post-hoc) survey sites that share similar characteristics. For this purpose, we will use data collected through the network's vegetation monitoring efforts. We will also use other data (e.g., climate) collected by SOPN and other organizations as covariates when assessing population trends for birds. Finally, land-




Figure 2.2. Distance sampling works by estimating a detection profile (graph) as a function of distance from which either individual or groups of birds are observed from the transect.

bird population parameters, coupled with detailed environmental information, can be used to build habitat-association models (e.g., Manley et al. 2004) that can inform conservation efforts and scientific inquiry throughout the region.

### 2.4 Reporting

The primary monitoring objectives focus on longterm changes and trends, and monitoring must be conducted for a number of years before meaningful estimates related to trends are feasible. Consequently, it is neither practical nor useful to conduct comprehensive analyses for each objective on an annual basis. Instead, we will provide annual basic data summaries and, once every five years, a comprehensive synthesis report that will go into much

It is neither practical nor useful to conduct comprehensive analyses for each objective on an annual basis. Instead, we will provide annual basic data summaries and, once every five years, a comprehensive synthesis report that will go into much greater depth, including analyses for all objectives and interpretations in broader ecological context.

greater depth, including analyses for all objectives and interpretations in broader ecological context.

Field methods for estimating all three primary objectives are essentially the same; analyses and evaluation procedures used to estimate trends will differ.

### 2.5 Accessing the Data

The Rocky Mountain Bird Observatory (RMBO), our primary cooperator for this project, manages the bird monitoring data associated with it. Other networks using RMBO also use this service and have found it to be efficient and effective. This enables SOPN data to be stored in the same database as that of several other networks and organizations, which in turn allows for a more comprehensive regional assessment. SOPN and its parks will have easy access to the data upon completion of the new Avian Data Center, expected in February, 2012.

### 3 Results and Discussion

We had a total of 1,552 point visits (the number of unique points multiplied by the number of visits) on 34 transects or grids (Table 3-1). Of these, 1,140 were point visits in grassland habitats (including 33 in pinyon-juniper woodland habitat) and 412 were point visits in riparian habitats. We recorded a total of 12,528 individual birds (of 164 species) during our point visits, with an additional 422 individual birds detected as flyovers.

Chickasaw NRA had the highest number of individual birds counted (n = 3,079). Lyndon B. Johnson National Historical Park (NHP) had the lowest number of birds counted (n = 466). We observed the greatest number of species at Chickasaw NRA (n = 85) and the fewest at Lyndon B. Johnson NHP (n = 32) (Table 3-2). Species richness and community composition varied widely among the parks surveyed. The number of individuals or species detected is influenced not only by the number of points and visits, but also by the size and diversity of available habitats.

Western meadowlark was the most commonly detected species within the SOPN (n = 1,155) (see Table 3-3). Eight species were detected only once during surveys. Three species, brown-headed cowbird, western kingbird, and mourning dove, were detected at all surveyed parks (as they were in 2010), whereas numerous species were detected at one or very few parks.

Table 3-2. Number of species observed in each habitat class (grassland, pinyon-juniper woodland, and riparian) at each park, 2011

Park	9	Species d	etecte	t
Park	Grass.	Wood.	Rip.	Total <sup>1</sup>
Bent's Old Fort NHS	44		43	53
Capulin Volcano NM	42	36 <sup>2</sup>		52
Chickasaw NRA	85			85
Fort Larned NHS	29		40	45
Fort Union NM	35			35
Lake Meredith NRA	33		48	60
Lyndon B. Johnson NHP	15		28	32
Pecos NHP	42		61	68
Sand Creek Massacre NHS	28		29	39
Washita Battlefield NHS	60			60
Total <sup>1</sup>	146	36	118	164

<sup>&</sup>lt;sup>1</sup> Totals do not necessarily equal the sum of the numbers shown for parks or habitat classes, as a single species may have been observed in more than one park or habitat class. Numbers do not include incidental observations.

Table 3-1. The number of point visits (# of unique points multiplied by # of visits) and individual birds counted in each habitat class at each SOPN park, 2011

Park	Gras	sland	Pinyon Wood	•	Ripa	rian	Total birds		
Park	# Point Visits	# Birds	# Point Visits	# Birds	# Point Visits	# Birds	detected		
Bent's Old Fort NHS	105	702			57	613	1,315		
Capulin Volcano NM	50	468	33	315			783		
Chickasaw NRA	204	3,079					3,079		
Fort Larned NHS	75	362			54				
Fort Union NM	180	719					719		
Lake Meredith NRA	114	384			114	572	956		
Lyndon B. Johnson NHP	18	114			51	352	466		
Pecos NHP	136	717			88	616	1,333		
Sand Creek Massacre NHS	120	916			48	639	1,555		
Washita Battlefield NHS	105	1,458					1,458		
Total	1,107	8,919	33	315	412	3,294	12,528		

Note: Bird counts reported here do not include birds observed flying overhead that did not use the habitat (i.e., flyovers).

<sup>&</sup>lt;sup>2</sup>Some pinyon-juniper woodlands that were targeted for conversion to grassland prior to 2010 sampling were sampled in both 2010 and 2011.

Table 3-3. Total number of individual birds observed of each species during surveys in all SOPN parks, 2011

Common name	# of birds	Common name	# of bird
Western Meadowlark	1155	Indigo Bunting	71
Mourning Dove	896	Northern Flicker	71
Northern Cardinal	505	Bewick's Wren	70
Cassin's Sparrow	440	Yellow Warbler	69
Northern Mockingbird	412	Cedar Waxwing	67
Franklin's Gull	374	Carolina Wren	65
Red-winged Blackbird	372	Eastern Kingbird	65
Barn Swallow	363	Western Scrub-Jay	64
Dickcissel	361	Scissor-tailed Flycatcher	62
Field Sparrow	352	<b>Great Crested Flycatcher</b>	61
Brown-headed Cowbird	322	<b>Grasshopper Sparrow</b>	59
Western Kingbird	299	Red-bellied Woodpecker	59
Chipping Sparrow	288	Blue Jay	58
Eastern Meadowlark	243	Violet-green Swallow	58
_ark Sparrow	229	Canada Goose	56
Гurkey Vulture	204	Common Yellowthroat	56
Spotted Towhee	187	Black-crested Titmouse	55
Cassin's Kingbird	183	Brown Thrasher	54
House Wren	165	Yellow-billed Cuckoo	50
American Crow	160	Ash-throated Flycatcher	45
Northern Bobwhite	160	Downy Woodpecker	45
Bullock's Oriole	144	Eurasian Collared-Dove	45
Western Wood-Pewee	141	Lincoln's Sparrow	40
Painted Bunting	133	Juniper Titmouse	39
Black-headed Grosbeak	122	American Kestrel	38
Carolina Chickadee	120	Eastern Bluebird	38
Blue-gray Gnatcatcher	110	Yellow-breasted Chat	37
Black Vulture	106	Mountain Chickadee	34
Orchard Oriole	99	Warbling Vireo	34
Horned Lark	98	Wild Turkey	31
Vesper Sparrow	98	Red-tailed Hawk	30
Common Raven	96	Say's Phoebe	30
Baltimore Oriole	95	Song Sparrow	30
American Robin	90	Mallard	29
Pinyon Jay	86	Green-tailed Towhee	28
Common Grackle	85	Common Nighthawk	26
Red-headed Woodpecker	85	Lark Bunting	25
Northern Rough-winged Swallow	81	White-crowned Sparrow	25
Ring-necked Pheasant	80	Rock Wren	24
Tufted Titmouse	79	Summer Tanager	23
Mississippi Kite	76	European Starling	22
Cliff Swallow	72	Killdeer	22
Blue Grosbeak	71	White-breasted Nuthatch	22

Table 3-3. Total number of individual birds observed of each species during surveys in all SOPN parks, 2011, cont.

Common name	# of birds	Common name	# of bird
American Goldfinch	20	Burrowing Owl	4
Great-tailed Grackle	20	Cattle Egret	4
Lesser Goldfinch	20	Double-crested Cormorant	4
Gray Catbird	19	Greater Roadrunner	4
Chimney Swift	18	Northern Harrier	4
Great Blue Heron	18	Pine Siskin	4
Hairy Woodpecker	18	Swainson's Hawk	4
Mountain Bluebird	18	Black-throated Gray Warbler	3
astern Phoebe	17	Cooper's Hawk	3
lepatic Tanager	16	Gray Vireo	3
Vood Duck	15	Green Heron	3
Vestern Bluebird	14	Little Blue Heron	3
Great Egret	13	Northern Parula	3
Eastern Wood-Pewee	12	Olive-sided Flycatcher	3
Ruby-throated Hummingbird	12	Savannah Sparrow	3
ellow-rumped Warbler	12	Yellow-throated Vireo	3
Black Phoebe	11	Yellow-throated Warbler	3
rewer's Blackbird	11	American Avocet	2
adder-backed Woodpecker	11	Black-capped Chickadee	2
Plumbeous Vireo	11	Bushtit	2
nowy Egret	11	Canyon Wren	2
Black-chinned Hummingbird	10	Clark's Nutcracker	2
Red-shouldered Hawk	10	Gray Flycatcher	2
elted Kingfisher	9	House Finch	2
Canyon Towhee	9	Red-eyed Vireo	2
Great Horned Owl	9	Virginia's Warbler	2
uddy Duck	9	Willow Flycatcher	2
potted Sandpiper	9	Acadian Flycatcher	1
Vestern Tanager	9	Black-billed Magpie	1
White-eyed Vireo	9	Ferruginous Hawk	1
Vhite-winged Dove	9	Louisiana Waterthrush	1
Rose-breasted Grosbeak	8	Red Crossbill	1
Rufous-crowned Sparrow	8	Ruby-crowned Kinglet	1
louse Sparrow	7	Tree Swallow	1
ewis's Woodpecker	7	Virginia Rail	1
Clay-colored Sparrow	6	Unidentified birds	193
Dark-eyed Junco	6	Total	12,528
Purple Martin	6	Note: Species are listed in rank order from	
Black-throated Sparrow	5	monly detected. No. of birds is the total r	no. of individua
Blue-winged Teal	5	counted. Due to the potential to confour these values exclude birds flying overhead	

Swainson's Thrush

Black-and-white Warbler

Bell's Vireo

5

4

4

these values exclude birds flying overhead/not using the habitat. Unidentified birds were included in the total no. of birds recorded during surveys, but not in counts of the no. of species detected per park.

Common name	Scientific name	BEOL	CAVO	CHIC	FOLS	FOUN	LAMR	LYJ0	PECO	SAND	WARA
Acadian flycatcher	Empidonax virescens			•							
American avocet	Recurvirostra americana	0					•				
American bittern	Botaurus lentiginosus	0						0			
American coot	Fulica americana	0		0			0	0			
American crow	Corvus brachyrhynchos	О		•	0	0	0	0	•		•
American goldfinch	Spinus tristis	•		•	•		0	0	0	0	•
American kestrel	Falco sparverius	•	О			•	•	О	0	0	0
American pipit	Anthus rubescens							0			
American redstart	Setophaga ruticilla	0									
American robin	Turdus migratorius	•	•	•	•	•	0	О	•	0	
American tree sparrow	Spizella arborea						0				С
American wigeon	Anas americana							o			
Ash-throated flycatcher	Myiarchus cinerascens	•	•			•	•	О	•		
Bald eagle	Haliaeetus leucocephalus							0			
Baltimore oriole	Icterus galbula			•	•					•	
Barn owl	Tyto alba					0	0			0	
Barn swallow	Hirundo rustica	•	0	•	•	•	•	•	•	•	•
Barred owl	Strix varia			0							С
Bell's vireo	Vireo bellii	•			0		0	0			С
Belted kingfisher	Megaceryle alcyon	•		•			0		0		•
Bewick's wren	Thryomanes bewickii		•	•			•	•	•		•
Black phoebe	Sayornis nigricans								•		
Black rail	Laterallus jamaicensis	0									
Black tern	Chlidonias niger	О									
Black vulture	Coragyps atratus			•				•			
Black-and-white warbler	Mniotilta varia			•				o			
Black-billed cuckoo	Coccyzus erythropthalmus				0						
Black-billed magpie	Pica hudsonia				0	•			0		
Blackbird	Icteridae						0	0	0		С
Blackburnian warbler	Dendroica fusca							О			
Black-capped chickadee	Poecile atricapillus		•		0						
Black-capped gnatcatcher	Polioptila nigriceps			0							
Black-chinned hummingbird	Archilochus alexandri		•			0		0	•		
Black-crested titmouse	Baeolophus atricristatus							•			

Table 3-4. Parks where each species was detected, April through July 2011, cont.

Common name	Scientific name	BEOL	CAVO	CHIC	FOLS	FOUN	LAMR	OLYJO	PECO	SAND	WABA
Black-crowned night-heron	Nycticorax nycticorax	0		О			О				
Black-headed grosbeak	Pheucticus melanocephalus	•	•			•	0		•		
Black-necked stilt	Himantopus mexicanus						О				
Black-throated gray warbler	Dendroica nigrescens								•		
Black-throated green warbler	Dendroica virens							o			
Black-throated sparrow	Amphispiza bilineata						•				
Blue grosbeak	Passerina caerulea	•	0	•		0	•	0	•	•	•
Blue jay	Cyanocitta cristata	•		•	•		•	•		•	0
Blue-gray gnatcatcher	Polioptila caerulea		•	•		•		0	0		•
Blue-headed vireo	Vireo solitarius							0			
Blue-winged teal	Anas discors	0					•	0		0	
Blue-winged warbler	Vermivora cyanoptera							0			
Boat-tailed grackle	Quiscalus major			o							
Brewer's blackbird	Euphagus cyanocephalus					0		0	•	0	
Brewer's sparrow	Spizella breweri		0			0					
Broad-tailed hummingbird	Selasphorus platycercus		0			0			0		
Broad-winged hawk	Buteo platypterus			0				0			
Bronzed cowbird	Molothrus aeneus							0			
Brown creeper	Certhia americana		0					0			
Brown thrasher	Toxostoma rufum	•		•	•		o	0		0	•
Brown-headed cowbird	Molothrus ater	•	•	•	•	•	•	•	•	•	•
Bullock's oriole	Icterus bullockii	•	•			•	•	•	•	•	•
Burrowing owl	Athene cunicularia	•								0	
Bushtit	Psaltriparus minimus								•		
Cactus wren	Campylorhynchus brunneicapillus						o				
Calliope hummingbird	Stellula calliope		o								
Canada goose	Branta canadensis			•		•	o		o		0
Canyon towhee	Melozone fusca		•			0			•		
Canyon wren	Catherpes mexicanus		0			0	•		o		
Carolina chickadee	Poecile carolinensis			•			•	•			•
Carolina wren	Thryothorus ludovicianus			•				•			•
Cassin's kingbird	Tyrannus vociferans	0	•			•			•		

<sup>• =</sup> species detected in 2011 survey

o = species not detected in 2011 survey, but known to occur in the park, including species that migrate through or winter in the park

Table 3-4. Parks where each species was detected, April through July 2011, cont.

Common name	Scientific name	BEOL	CAVO	CHIC	FOLS	FOUN	LAMR	CYJO	PECO	SAND	WABA
Cassin's sparrow	Peucaea cassinii		•		<u> </u>	•	-		0	•	•
Cattle egret	Bubulcus ibis			0				•			
Cedar waxwing	Bombycilla cedrorum			•				0	0		•
Chestnut-sided warbler	Dendroica pensylvanica							0		0	
Chihuahuan raven	Corvus cryptoleucus	0	0								
Chimney swift	Chaetura pelagica			•	0			0			•
Chipping sparrow	Spizella passerina	0		•		0	0	0	•	0	0
Chuck-will's-widow	Caprimulgus carolinensis			0				0			
Cinnamon teal	Anas cyanoptera	0					0	0			
Clark's nutcracker	Nucifraga columbiana								•		
Clay-colored sparrow	Spizella pallida							0		0	•
Cliff swallow	Petrochelidon pyrrhonota			•	•	•	•	•		0	•
Common grackle	Quiscalus quiscula	•	0	•	•	0	•	•		•	•
Common moorhen	Gallinula chloropus						0				
Common nighthawk	Chordeiles minor	•	•	0	0	0	0	0	•	•	0
Common poorwill	Phalaenoptilus nuttallii	0	0				0				
Common raven	Corvus corax		•			•			•		
Common snipe	Gallinago gallinago							0			
Common yellowthroat	Geothlypis trichas	•		•	0	0	•	0	•	•	•
Cooper's hawk	Accipiter cooperii		0	•			•	0	0		0
Cordilleran flycatcher	Empidonax occidentalis		0						0		
Crested caracara	Caracara cheriway							0			
Curve-billed thrasher	Toxostoma curvirostre					0					
Dark-eyed junco	Junco hyemalis		•				0	0	0		•
Dickcissel	Spiza americana	0		•	•		•	0		•	•
Double-crested cormorant	Phalacrocorax auritus						0	•			
Downy woodpecker	Picoides pubescens	•		•	•		0	0		•	•
Eastern bluebird	Sialia sialis	0		•	0		0	0		•	•
Eastern kingbird	Tyrannus tyrannus	•		•	•		0	0		•	o
Eastern meadowlark	Sturnella magna			0	•		•	0			•
Eastern phoebe	Sayornis phoebe			•		0	0	•			•
Eastern screech-owl	Megascops asio			0	0		0	0			
Eastern towhee	Pipilo erythrophthalmus							0			
Eastern wood-pewee	Contopus virens			•	0			0			

Table 3-4. Parks where each species was detected, April through July 2011, cont.

Common name	Scientific name	BEOL	CAVO	SHO	FOLS	FOUN	LAMR	LYJO	PECO	SAND	WABA
Eurasian collared-dove	Streptopelia decaocto	•	•	0	•	•	•	О	•	•	
European starling	Sturnus vulgaris	•		o	•	О	•	О		•	
Ferruginous hawk	Buteo regalis	О				•					
Field sparrow	Spizella pusilla			•			•	•			•
Forster's tern	Sterna forsteri	0						0			
Fox sparrow	Passerella iliaca							o			
Franklin's gull	Leucophaeus pipixcan			•				0			
Gadwall	Anas strepera						0	0			
Golden-crowned kinglet	Regulus satrapa							0			
Golden-fronted woodpecker	Melanerpes aurifrons							0			
Grace's warbler	Dendroica graciae								0		
Grasshopper sparrow	Ammodramus savannarum	О			•		•	o		•	•
Gray catbird	Dumetella carolinensis			•	•			0	•		
Gray flycatcher	Empidonax wrightii			0			0		•		
Gray vireo	Vireo vicinior								•		
Gray-cheeked thrush	Catharus minimus						0				
Great blue heron	Ardea herodias	•		•	0	0	0	•	•	•	•
Great crested flycatcher	Myiarchus crinitus	0		•	•			•			•
Great egret	Ardea alba			•	0		0	0			•
Great horned owl	Bubo virginianus	•	0	o	0	o	•	0	0	•	0
Greater roadrunner	Geococcyx californianus			o			•	0	0		0
Greater yellowlegs	Tringa melanoleuca							0			
Great-tailed grackle	Quiscalus mexicanus	О		•	•	0		•	0		•
Green heron	Butorides virescens	0		o			0	•	0		•
Green kingfisher	Chloroceryle americana							0			
Green-tailed towhee	Pipilo chlorurus		•			0			•		
Green-winged teal	Anas crecca						0	0			
Hairy woodpecker	Picoides villosus		•	•				0	•		•
Harris' sparrow	Zonotrichia querula							О			0
Hepatic tanager	Piranga flava		•						•		
Hermit thrush	Catharus guttatus		0					0		0	
Hooded warbler	Wilsonia citrina			0				0			

<sup>• =</sup> species detected in 2011 survey

o = species not detected in 2011 survey, but known to occur in the park, including species that migrate through or winter in the park

Table 3-4. Parks where each species was detected, April through July 2011, cont.

Common name	Scientific name	BEOL	CAVO	CHIC	FOLS	FOUN	LAMR	OLYJO	PECO	SAND	WABA
Horned lark	Eremophila alpestris	0	•			•			-	•	
House finch	Carpodacus mexicanus		•			0		0	0		
House sparrow	Passer domesticus		0	0	•		0	0			0
House wren	Troglodytes aedon					0		0	0		•
Hudsonian godwit	Limosa haemastica							0			
Inca dove	Columbina inca							0			
Indigo bunting	Passerina cyanea			•			•	0		0	0
Juniper titmouse	Baeolophus ridgwayi		•			•			•		
Killdeer	Charadrius vociferus			0		0	•	0	0	•	•
Ladder-backed woodpecker	Picoides scalaris	0					0	•	•		
Lark bunting	Calamospiza melanocorys	0			0		•			0	0
Lark sparrow	Chondestes grammacus	•	•			•	0	•	•	•	•
Lazuli bunting	Passerina amoena	0									
Le Conte's sparrow	Ammodramus leconteii							0			
Least flycatcher	Empidonax minimus			О							
Least sandpiper	Calidris minutilla			0				0			
Lesser goldfinch	Spinus psaltria	О	•			О		О	•		•
Lesser nighthawk	Chordeiles acutipennis							0			
Lesser scaup	Aythya affinis							О			
Lesser yellowlegs	Tringa flavipes							0			
Lewis's woodpecker	Melanerpes lewis	•	О								
Lincoln's sparrow	Melospiza lincolnii			•				0		o	o
Little blue heron	Egretta caerulea			•				О			
Loggerhead shrike	Lanius ludovicianus	0				o	0	o		o	0
Long-billed dowitcher	Limnodromus scolopaceus							o			
Louisiana waterthrush	Parkesia motacilla			•				o			
MacGillivray's warbler	Oporornis tolmiei		О					О	О		
Magnolia warbler	Dendroica magnolia							o			
Mallard	Anas platyrhynchos	0			•	•	•	О	•	О	О
Mississippi kite	Ictinia mississippiensis			•			•	o			•
Mountain bluebird	Sialia currucoides		•			•			•		
Mountain chickadee	Poecile gambeli		•						•		
Mountain plover	Charadrius montanus									0	
Mourning dove	Zenaida macroura	•	•	•	•	•	•	•	•	•	•

Table 3-4. Parks where each species was detected, April through July 2011, cont.

Common name	Scientific name	BEOL	CAVO	CHIC	FOLS	FOUN	LAMR	O[\J	PECO	SAND	WABA
Northern bobwhite	Colinus virginianus	•		•	0		•	0	0		•
Northern cardinal	Cardinalis cardinalis		•	•	•		•	•			•
Northern flicker	Colaptes auratus	•	•	•	•	•	•	О	•	•	•
Northern harrier	Circus cyaneus	•			0		0	0		0	0
Northern mockingbird	Mimus polyglottos	•	•	•		•	•	•	•	•	•
Northern parula	Parula americana			•							
Northern pintail	Anas acuta							О			
Northern rough-winged swallow	Stelgidopteryx serripennis	0	•	•		0		o	•		0
Northern shoveler	Anas clypeata	0					0	О			
Olive-sided flycatcher	Contopus cooperi			0			•	О			
Orange-crowned warbler	Oreothlypis celata							О			
Orchard oriole	Icterus spurius	•		•	•		•	•		•	
Osprey	Pandion haliaetus							О	0		
Painted bunting	Passerina ciris			•			•	o			•
Peregrine falcon	Falco peregrinus		0								
Pied-billed grebe	Podilymbus podiceps			0				o			
Pileated woodpecker	Dryocopus pileatus			О							О
Pine siskin	Spinus pinus		o					o	•		
Pinyon jay	Gymnorhinus cyanocephalus		•			•			•		
Plumbeous vireo	Vireo plumbeus		•						•		
Prairie falcon	Falco mexicanus	0	o			0					
Prothonotary warbler	Protonotaria citrea			o							
Purple finch	Carpodacus purpureus							О			
Purple martin	Progne subis			0				o			•
Red crossbill	Loxia curvirostra								•		
Red-bellied woodpecker	Melanerpes carolinus			•	•		•		•		•
Red-breasted nuthatch	Sitta canadensis								0		
Red-eyed vireo	Vireo olivaceus			•							
Redhead	Aythya americana							О			
Red-headed woodpecker	Melanerpes erythrocephalus	•		•	•		•	О		•	•
Red-shouldered hawk	Buteo lineatus			•				О			
Red-tailed hawk	Buteo jamaicensis	•	•	•	•	0	•	o	•	•	•

<sup>• =</sup> species detected in 2011 survey

o = species not detected in 2011 survey, but known to occur in the park, including species that migrate through or winter in the park

Table 3-4. Parks where each species was detected, April through July 2011, cont.

Camman	Caiantifianama	BEOL	CAVO	CHIC	FOLS	FOUN	LAMR	OLYJO	PECO	SAND	WABA
Common name  Red-winged blackbird	Scientific name  Agelaius phoeniceus			•	•	•	•		•	S	>
Ringed kingfisher	-	•		•	•	•	•	•	•	•	•
	Megaceryle torquata							0			
Ring-necked duck	Aythya collaris							0			
Ring-necked pheasant	Phasianus colchicus	•		•	•		•			•	
Rock pigeon	Columba livia	0		0	0			0			
Rock wren	Salpinctes obsoletus	0	•			•	•		•	0	
Rose-breasted grosbeak	Pheucticus Iudovicianus				•		0	0			
Rough-legged hawk	Buteo lagopus										0
Ruby-crowned kinglet	Regulus calendula							0	•		
Ruby-throated hummingbird	Archilochus colubris			•				0			•
Ruddy duck	Oxyura jamaicensis						•	0			
Rufous hummingbird	Selasphorus rufus		0	0							
Rufous-crowned sparrow	Aimophila ruficeps			•			•	0	0		
Rusty blackbird	Euphagus carolinus							0			
Sandhill crane	Grus canadensis							0			
Savannah sparrow	Passerculus sandwichensis							0			•
Say's phoebe	Sayornis saya	0	o			•	•	0	•	•	
Scaled quail	Callipepla squamata						0			0	
Scissor-tailed flycatcher	Tyrannus forficatus			•	•		•	•			•
Sharp-shinned hawk	Accipiter striatus						0	0			
Short-eared owl	Asio flammeus									0	0
Snowy egret	Egretta thula			•				0			
Solitary sandpiper	Tringa solitaria							0			
Song sparrow	Melospiza melodia			•			0	0	•		0
Sora	Porzana carolina	0									
Spotted sandpiper	Actitis macularius	0		0			0	0	•		
Spotted towhee	Pipilo maculatus		•		О	•	0		•	0	0
Steller's jay	Cyanocitta stelleri								o		
Stilt sandpiper	Calidris himantopus							0			
Summer tanager	Piranga rubra			•			•	•			0
Swainson's hawk	Buteo swainsoni	•		0		0	0	0		•	0
Swainson's thrush	Catharus ustulatus			•						0	
Tennessee warbler	Oreothlypis peregrina							0			
Tree swallow	Tachycineta bicolor			•							0

Table 3-4. Parks where each species was detected, April through July 2011, cont.

		BEOL	CAVO	CHIC	FOLS	FOUN	LAMR	LYJO	PECO	SAND	WABA
Common name	Scientific name	8	J	ō	표	포	7	2	4	S	3
Tricolored heron	Egretta tricolor							0			
Tufted titmouse	Baeolophus bicolor			•				0			•
Turkey vulture	Cathartes aura	•	•	•	•	•	•	•	•	0	•
Upland sandpiper	Bartramia longicauda							0			0
Veery	Catharus fuscescens							0			
Vermilion flycatcher	Pyrocephalus rubinus							0			
Vesper sparrow	Pooecetes gramineus		•	•		•	•	0	0	0	
Violet-green swallow	Tachycineta thalassina	0	•			•			•		
Virginia rail	Rallus limicola	•					o				
Virginia's warbler	Oreothlypis virginiae		•			0			0		
Warbling vireo	Vireo gilvus	•	0	•	•				0	•	
Western bluebird	Sialia mexicana		•						•		
Western kingbird	Tyrannus verticalis	•	•	•	•	•	•	•	•	•	•
Western meadowlark	Sturnella neglecta	•	•		•	•	•	0	•	•	•
Western sandpiper	Calidris mauri							0			
Western scrub-jay	Aphelocoma californica		•			•			•		
Western tanager	Piranga ludoviciana	0	•						•		
Western wood-pewee	Contopus sordidulus	•	•			0	0		•	•	
White-breasted nuthatch	Sitta carolinensis	•	•	•	•		•		•		
White-crowned sparrow	Zonotrichia leucophrys			•			•	0	0	0	0
White-eyed vireo	Vireo griseus			•				0			
White-faced ibis	Plegadis chihi	0					o				
White-throated sparrow	Zonotrichia albicollis							0			0
White-throated swift	Aeronautes saxatalis		0								
White-winged dove	Zenaida asiatica		•					•	•		
Wild turkey	Meleagris gallopavo	•	0	•	•	0	0	0			•
Willet	Tringa semipalmata								О		
Willow flycatcher	Empidonax traillii	0					•		0		
Wilson's phalarope	Phalaropus tricolor							0			
Wilson's warbler	Wilsonia pusilla							0	0		
Winter wren	Troglodytes hiemalis							0			

<sup>• =</sup> species detected in 2011 survey

o = species not detected in 2011 survey, but known to occur in the park, including species that migrate through or winter in the park

Table 3-4. Parks where each species was detected, April through July 2011, cont.

		BEOL	CAVO	CHIC	FOLS	FOUN	LAMR	OLYJ	PECO	SAND	WABA
Common name	Scientific name	Ω	Ú	U	ŭ	ĭ	ב	2	<u> </u>	S,	_ >
Wood duck	Aix sponsa			o	•			0			
Yellow warbler	Dendroica petechia	•		•	•	О	•	О	•	•	•
Yellow-bellied flycatcher	Empidonax flaviventris							0			
Yellow-bellied sapsucker	Sphyrapicus varius							0			
Yellow-billed cuckoo	Coccyzus americanus	•		•	•		0	•		•	•
Yellow-breasted chat	Icteria virens	•		•			0		•		
Yellow-headed blackbird	Xanthocephalus xanthocephalus	О						0			О
Yellow-rumped warbler	Dendroica coronata		•	•			•	0	•		•
Yellow-throated vireo	Vireo flavifrons			•				0			
Yellow-throated warbler	Dendroica dominica			•							

*Note:* Unverified observations of additional species in a park are not included.

<sup>• =</sup> species detected in 2011 survey

o = species not detected in 2011 survey, but known to occur in the park, including species that migrate through or winter in the park

# 3.1 Bent's Old Fort National Historic Site

### 3.1.1 2011 sampling

During June and July of 2011, we sampled five transects/grids at Bent's Old Fort National Historic Site (NHS) (Figure 3.1.1). Not all points targeted for sampling were sampled in 2011 due to logistical constraints. Four grids were in grassland habitat (shortgrass prairie) with 4 to 13 unique points each (Table 3.1.1). One grid was located in a riparian area (cottonwood bottom) with 19 unique points. Most points were surveyed three times for a total of 162 point visits (the number of unique points multiplied by the number of visits) at the park in 2011, compared to 187 point visits in 2010.

#### 3.1.2 Results and discussion

During 2011, 1,315 birds of 53 species were counted at Bent's Old Fort NHS (Table 3.1.2). Mourning dove was the most commonly counted

species (22%), followed by western meadowlark (14%), red-winged blackbird (9%), and northern mockingbird (5%). No new species were detected for the park during the survey.

The cottonwood transect along the Arkansas River and the adjacent upland transect continue to yield the highest species diversity among the transects at the park. Species detected at these two transects included the three most abundant bird species in the park— mourning dove, western meadowlark, and red-winged blackbird- and other prominent species, such as blue grosbeak, brown-headed cowbird, house wren, northern bobwhite, northern mockingbird, western kingbird, and yellow-breated chat. Black rail and dickcissel, detected in 2010, were absent in 2011. Although not new species for the park, Virginia rail and Lewis's woodpecker were detected in point count surveys for the first time since the surveys were initiated in 2009. Other interesting species were northern harrier, a singing indigo bunting, a pair of burrowing owls in the prairie dog colony, and a singing Cassin's sparrow.

Table 3.1.1. Habitat type, number of points, and sampling dates for each transect or grid at Bent's Old Fort NHS, 2011

Transect/Grid	Habitat class	Habitat type	# points	# visits	Visit 1	Visit 2	Visit 3
CWOOD	Riparian	Cottonwood bottom	19	3	6/26 - 7/1	6/27 - 7/3	6/28 - 7/3
GRASS	Grassland	Shortgrass prairie	9	3	6/26 - 6/30	6/27 - 7/1	6/28 - 7/3
PDOG	Grassland	Shortgrass prairie	9	3	7/1	7/2	7/4
REST	Grassland	Shortgrass prairie	4	3	6/26 - 6/30	6/27 - 7/1	6/28 - 7/2
UPLAND	Grassland	Shortgrass prairie	13	3	6/30	7/2	7/2 - 7/3



Burrowing owls (Athene cunicularia) were observed at the prairie dog colony at Bent's Old Fort NHS in 2011.

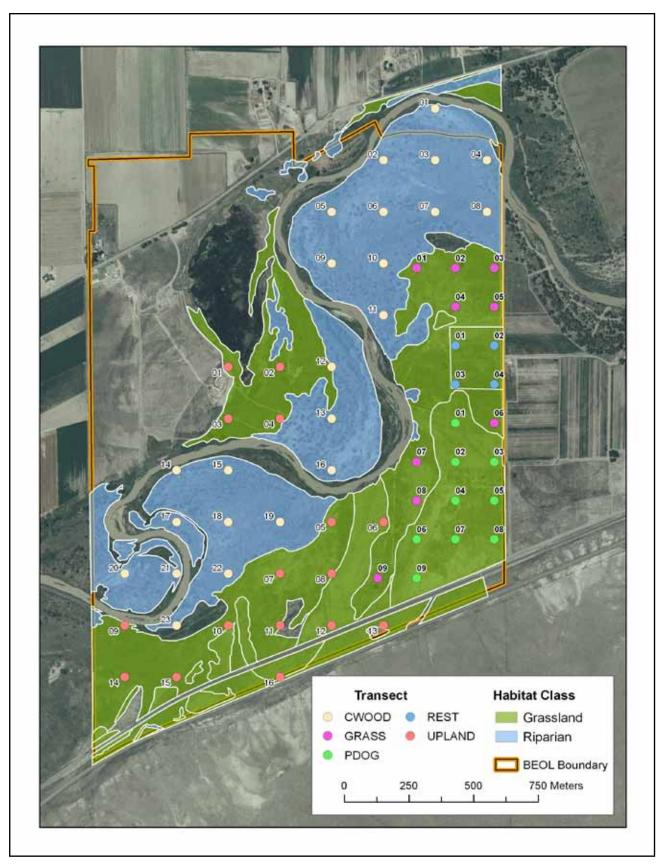


Figure 3.1.1. Point locations targeted for annual sampling at Bent's Old Fort NHS.

Table 3.1.2 Number of birds detected of each species counted in each habitat class, Bent's Old Fort NHS, 2011

	Habita	t class	# of birds detected		
Species	Grassland	Riparian	Total	% of total	
Mourning Dove	100	188	288	22	
Western Meadowlark	139	43	182	14	
Red-winged Blackbird	67	48	115	9	
Northern Mockingbird	43	26	69	5	
Northern Bobwhite	36	20	56	4	
Western Kingbird	37	18	55	4	
Brown-headed Cowbird	19	23	42	3	
House Wren	12	26	38	3	
Blue Grosbeak	23	10	33	3	
Yellow-breasted Chat	4	26	30	2	
Red-headed Woodpecker	13	14	27	2	
Barn Swallow	25	1	26	2	
Bullock's Oriole	7	18	25	2	
Eastern Kingbird	18	7	25	2	
Eurasian Collared-Dove	17	8	25	2	
American Kestrel	14	10	24	2	
Ring-necked Pheasant	14	10	24	2	
American Robin	8	9	17	1	
Northern Flicker	5	12	17	1	
Brown Thrasher	3	12	15	1	
European Starling	5	9	14	1	
Lark Sparrow	7	4	11	1	
Yellow Warbler	6	5	11	1	
Common Grackle	2	8	10	1	
Black-headed Grosbeak	3	6	9	1	
Common Yellowthroat	6	3	9	1	
Warbling Vireo	5	3	8	1	
Lewis's Woodpecker	6	1	7	1	
Cliff Swallow	6		6	0	
Killdeer	6		6	0	
Western Wood-Pewee		6	6	0	
American Goldfinch	3	2	5	0	
Blue Jay	3	2	5	0	
Orchard Oriole		5	5	0	
Bell's Vireo		4	4	0	
Burrowing Owl	4		4	0	
Northern Harrier	4		4	0	
White-breasted Nuthatch		4	4	0	
Ash-throated Flycatcher	2	1	3	0	
Common Nighthawk	2	1	3	0	
Great Horned Owl	2	1	3	0	

Table 3.1.2. Number of birds detected of each species in each habitat class, Bent's Old Fort NHS, 2011, cont.

Cuaria	Habita	t class	# of bird	ls detected
Species	Grassland	Riparian	Total	% of total
House Sparrow	3		3	0
Yellow-billed Cuckoo	2	1	3	0
Downy Woodpecker		2	2	0
Red-tailed Hawk	2		2	0
Belted Kingfisher		1	1	0
Cassin's Sparrow	1		1	0
Chimney Swift		1	1	0
Great Blue Heron	1		1	0
Indigo Bunting		1	1	0
Turkey Vulture		1	1	0
Virginia Rail	1		1	0
Wild Turkey	1		1	0
Unidentified Woodpecker	8	9	17	1
Unidentified Bird	3	3	6	0
Unidentified Oriole	2		2	0
Unidentified Swallow	2		2	0
Total	702	613	1,315	100

# 3.2 Capulin Volcano National Monument

### 3.2.1 2011 sampling

During June of 2011, we sampled two transects/ grids at Capulin Volcano NM (Figure 3.2.1). One transect was in the grassland habitat class (shortgrass prairie) and one was in the woodland habitat class (pinyon-juniper); the woodland habitat in which the transect was located was targeted for conversion to grassland prior to the 2010 sampling year, but this may no longer be the case. Not all points targeted for sampling in 2011 were sampled due to logistical constraints. The pinyon-juniper transect had 11 unique points and the shortgrass prairie transect had 17 unique points (Table 3.2.1). Most points were surveyed three times for a total of 83 point visits (the number of unique points multiplied by the number of visits) at the park in 2011, compared to 135 point visits in 2010.

#### 3.2.2 Results and discussion

During 2011, 783 birds of 52 species were counted at Capulin Volcano NM (Table 3.2.2). Spotted towhee was the most commonly counted species (17%). Also common were western wood-pewee (10%), northern mockingbird (10%), mourning dove (8%), black-headed grosbeak (6%), and lark sparrow (5%). Other prominent species included brown-headed cowbird (4%), chipping sparrow (4%), and mountain chickadee (4%).

Three new species were recorded in Capulin Volcano NM in 2011: northern cardinal, northern rough-winged swallow, and western bluebird. Several other interesting birds were noted: hepatic and western tanager, white-winged dove, canyon, green-tailed, and spotted towhee, and three species of wrens— Bewick's, house, and rock. Black-billed magpie and hairy woodpecker were detected for the first time in three years of point count surveys, but they are not new species for the park.

Table 3.2.1. Habitat type, number of points, and sampling dates for each transect or grid at Capulin Volcano NM, 2011

Transect/Grid	Habitat class	Habitat type	# points	# visits	Visit 1	Visit 2	Visit 3
PJ	Woodland	Pinyon-juniper	11	3	6/19 - 6/20	6/20 - 6/21	6/21 - 6/22
STEPPE	Grassland	Shortgrass prairie	17	3	6/20	6/20 - 6/21	6/21 - 6/22



The first verified observation of a western bluebird (*Sialia mexicana*) at Capulin Volcano NM was recorded in 2011.




Figure 3.2.1. Point locations targeted for annual sampling at Capulin Volcano NM.

Table 3.2.2. Number of birds detected of each species in each habitat class, Capulin Volcano NM, 2011

Species	Habita	at class	# of bird	ls detected
potted Towhee corthern Mockingbird Vestern Wood-Pewee dourning Dove ack-headed Grosbeak ark Sparrow rown-headed Cowbird nipping Sparrow dountain Chickadee reen-tailed Towhee resper Sparrow assin's Kingbird nyon Jay ue-gray Gnatcatcher folet-green Swallow fommon Raven sh-throated Flycatcher resser Goldfinch arkey Vulture fullock's Oriole ressin's Sparrow uniper Titmouse vestern Kingbird ranyon Towhee red-tailed Hawk vestern Scrub-Jay rewick's Wren rark-eyed Junco	Grassland	Woodland	Total	% of total
Spotted Towhee	67	63	130	17
Northern Mockingbird	67	10	77	10
Western Wood-Pewee	30	47	77	10
Mourning Dove	44	17	61	8
Black-headed Grosbeak	25	23	48	6
Lark Sparrow	34	5	39	5
Brown-headed Cowbird	15	16	31	4
Chipping Sparrow	6	23	29	4
Mountain Chickadee		28	28	4
Green-tailed Towhee	8	19	27	3
Vesper Sparrow	20		20	3
Cassin's Kingbird	17		17	2
Pinyon Jay	12	5	17	2
Blue-gray Gnatcatcher	12	3	15	2
Violet-green Swallow	13	2	15	2
Common Raven	10	2	12	2
Ash-throated Flycatcher	3	7	10	1
Lesser Goldfinch	5	4	9	1
Turkey Vulture	9		9	1
Bullock's Oriole	7	1	8	1
Cassin's Sparrow	6	2	8	1
Juniper Titmouse		6	6	1
Western Kingbird	6		6	1
Canyon Towhee	2	3	5	1
Red-tailed Hawk	5		5	1
Western Scrub-Jay	5		5	1
Bewick's Wren	2	2	4	1
Dark-eyed Junco	3	1	4	1
House Wren	3	1	4	1
Northern Flicker	4		4	1
Western Meadowlark	3	1	4	1
Mountain Bluebird	2	1	3	0
Northern Cardinal	3		3	0
Western Tanager	2	1	3	0
White-breasted Nuthatch		3	3	0
American Robin	2		2	0
Black-capped Chickadee	1	1	2	0
Common Nighthawk		2	2	0
Hairy Woodpecker		2	2	0
Horned Lark	2		2	0
Northern Rough-winged Swallow	2		2	0

Table 3.2.2. Number of birds detected of each species in each habitat class, Capulin Volcano NM, 2011, cont.

	Habita	at class	# of birds detected		
Species	Grassland			% of total	
Plumbeous Vireo	1	1	2	0	
Rock Wren		2	2	0	
Virginia's Warbler		2	2	0	
Western Bluebird		2	2	0	
Yellow-rumped Warbler		2	2	0	
Black-chinned Hummingbird	1		1	0	
Cliff Swallow	1		1	0	
Eurasian Collared-Dove	1		1	0	
Hepatic Tanager		1	1	0	
House Finch	1		1	0	
White-winged Dove	1		1	0	
Unidentified Chickadee		3	3	0	
Unidentified Woodpecker	2	1	3	0	
Unidentified Hummingbird	1		1	0	
Unidentified Raptor	1		1	0	
Unidentified Sparrow	1		1	0	
Total	468	315	783	100	

# 3.3 Chickasaw National Recreation Area

### 3.3.1 2011 sampling

During May of 2011, we sampled four transects/grids at Chickasaw NRA (Figures 3.3.1-1, -2, -3). All transects were in the grassland habitat class (upland grassland) with 13 to 19 unique points each (Table 3.3.1). Each point was surveyed three times for a total of 204 point visits (the number of unique points multiplied by the number of visits) at Chickasaw NRA.

#### 3.3.2 Results and discussion

During 2011, 3,709 birds of 85 species were counted at Chickasaw NRA; this park is unique among the SOPN because of its species richness (Table 3.3.2). Northern cardinal was the most commonly counted of the breeding birds in the park (11%). Other common species, in order of relative abundance, were field sparrow (9%), chipping sparrow (8%), turkey vulture (4%), American crow (4%), and brown-headed cowbird (4%). Four new species were found during surveys at the park; yellow-throated vireo and tree swallow were detected at points, and Acadian flycatcher (1 bird) and snowy egret (11 birds) were detected between points. Other new park species passing through on migration included white-crowned sparrow, vesper sparrow, vellowrumped warbler, and Franklin's gull (counted in relatively high numbers).



The yellow warbler (*Dendroica petechia*) was one of eight warbler species detected at Chickasaw NRA in 2011.

Several other species were prominent, most notably black vulture, blue-gray gnatcatcher, tufted titmouse, Carolina chickadee, painted bunting, indigo bunting, and mourning dove. Interesting birds included eight species of warblers, four species of vireos (white-eyed, warbling, red-eyed, and yellow-throated), and five species of woodpeckers. Although not new species for the park, yellow-throated warbler and little blue heron had not been detected in point count surveys since they were initiated in 2009.

Table 3.3.1. Habitat type, number of points, and sampling dates for each transect or grid at Chickasaw NRA, 2011

Transect/Grid	Habitat class	Habitat type	# points	# visits	Visit 1	Visit 2	Visit 3
5LAKES	Grassland	Upland grassland	19	3	5/5 - 5/9	5/12 - 5/13	5/13 - 5/14
NHUNT	Grassland	Upland grassland	13	3	5/5	5/11	5/13 - 5/15
WHUNT_E	Grassland	Upland grassland	18	3	5/4 - 5/5	5/11	5/14
WHUNT_W	Grassland	Upland grassland	18	3	5/3 - 5/4	5/9 - 5/10	5/15

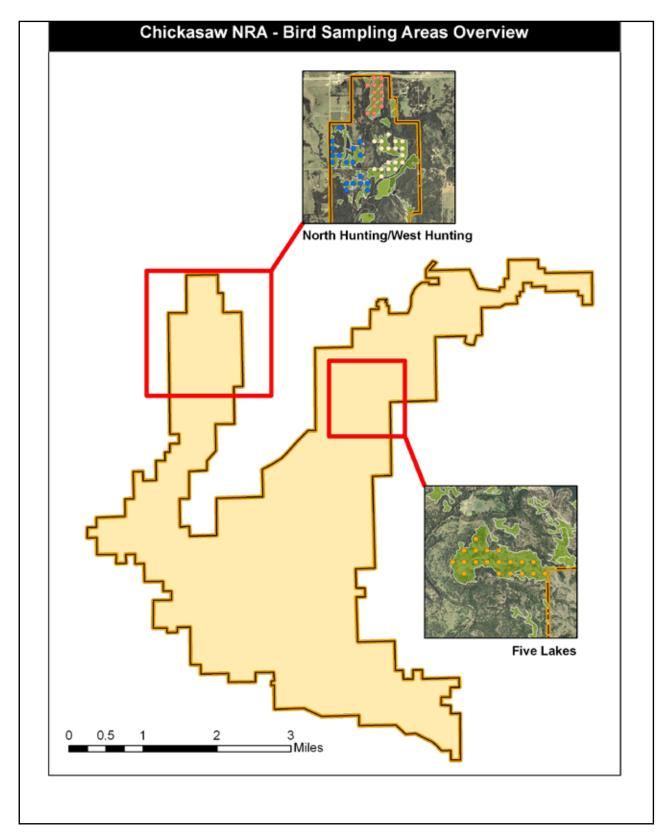


Figure 3.3.1-1. Bird sampling areas at Chickasaw NRA.

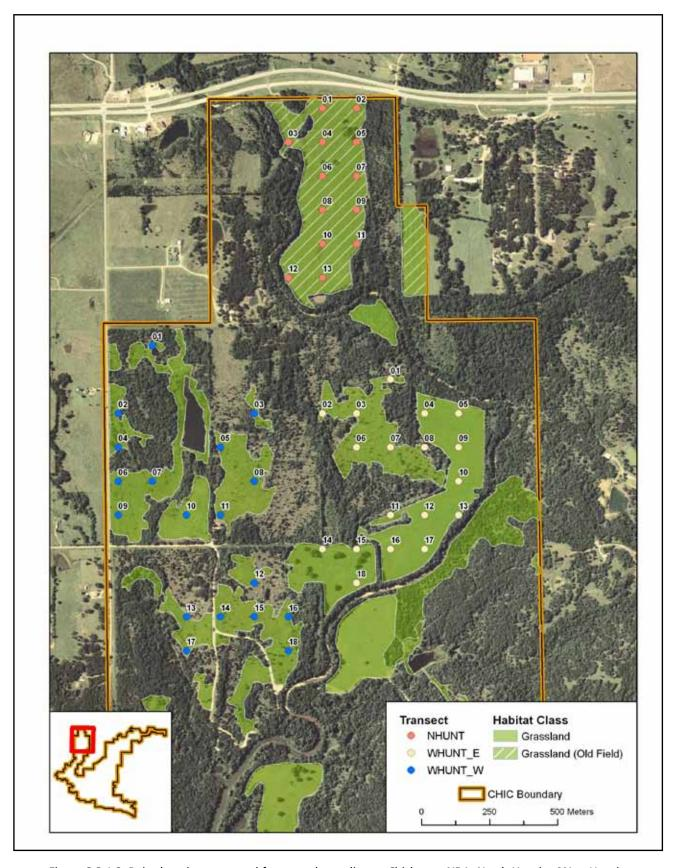


Figure 3.3.1-2. Point locations targeted for annual sampling at Chickasaw NRA, North Hunting/West Hunting.

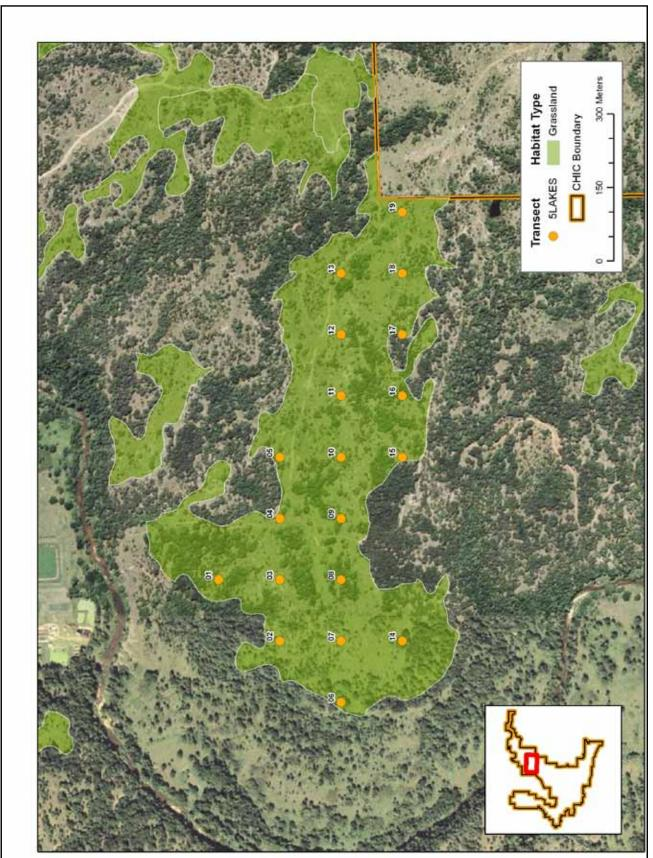


Figure 3.3.1-3. Point locations targeted for annual sampling at Chickasaw NRA, Five Lakes.

Table 3.3.2. Number of birds detected of each species in each habitat class, Chickasaw NRA, 2011

	# of birds	detected		# of birds	detected
Species	Total (grassland habitat)	% of total	Species	Total (grassland habitat)	% of tota
Franklin's Gull	374	12	Northern Flicker	13	0
Northern Cardinal	330	11	Eastern Wood-Pewee	12	0
Field Sparrow	288	9	Great Egret	12	0
Chipping Sparrow	232	8	Song Sparrow	12	0
Turkey Vulture	137	4	Carolina Wren	11	0
American Crow	128	4	Red-bellied Woodpecker	11	0
Brown-headed Cowbird	116	4	Snowy Egret	11	0
Carolina Chickadee	89	3	Red-shouldered Hawk	10	0
Painted Bunting	89	3	Ruby-throated Hummingbird	10	0
Black Vulture	78	3	Baltimore Oriole	9	0
Blue-gray Gnatcatcher	75	2	White-eyed Vireo	9	0
Tufted Titmouse	75	2	Cliff Swallow	8	0
Indigo Bunting	66	2	Red-tailed Hawk	8	0
Mourning Dove	54	2	American Goldfinch	7	0
Canada Goose	52	2	Bewick's Wren	7	0
Cedar Waxwing	52	2	Northern Bobwhite	7	0
Great Crested Flycatcher	49	2	Lark Sparrow	6	0
Barn Swallow	42	1	Scissor-tailed Flycatcher	6	0
Lincoln's Sparrow	40	1	Western Kingbird	6	0
Eastern Bluebird	34	1	American Robin	5	0
Yellow Warbler	33	1	Great Blue Heron	5	0
Mississippi Kite	31	1	Swainson's Thrush	5	0
Dickcissel	30	1	Black-and-white Warbler	4	0
Northern Rough-winged	25	1	Common Grackle	4	0
Swallow			Eastern Phoebe	4	0
White-crowned Sparrow	23	1	Yellow-rumped Warbler	4	0
Downy Woodpecker	21	1	Gray Catbird	3	0
Eastern Kingbird	19	1	House Wren	3	0
Summer Tanager	19	1	Little Blue Heron	3	0
Blue Jay	18	1	Northern Parula	3	0
Vesper Sparrow	18	1	White-breasted Nuthatch	3	0
Common Yellowthroat	17	1	Yellow-throated Vireo	3	0
Warbling Vireo	17	1	Yellow-throated Warbler	3	0
Wild Turkey	17	1	Orchard Oriole	2	0
Northern Mockingbird	16	1	Red-eyed Vireo	2	0
Chimney Swift	15	0	Rufous-crowned Sparrow	2	0
Red-headed Woodpecker	15	0	Acadian Flycatcher	1	0
Brown Thrasher	14	0	Belted Kingfisher	1	0
Red-winged Blackbird	14	0	Blue Grosbeak	1	0
Yellow-billed Cuckoo	14	0	Cooper's Hawk	1	0
Hairy Woodpecker	13	0	Great-tailed Grackle	1	0

Table 3.3.2. Number of detections of each species in each habitat class, Chickasaw NRA, 2011, cont.

	# of birds detected			
Species	Total (grassland habitat)	% of total		
Louisiana Waterthrush	1	0		
Ring-necked Pheasant	1	0		
Tree Swallow	1	0		
Yellow-breasted Chat	1	0		
Unidentified Woodpecker	36	1		
Unidentified Bird	6	0		
Unidentified Duck	2	0		
Unidentified Sparrow	2	0		
Unidentified Hummingbird	1	0		
Unidentified Warbler	1	0		
Total	3,079	100%		

### 3.4 Fort Larned National Historic Site

### 3.4.1 2011 sampling

During June of 2011, we sampled three transects/ grids at Fort Larned NHS (Figure 3.4.1). Two transects were in grassland habitat (upland grassland) with 11 and 14 unique points each. One transect was in the riparian habitat class (riparian woodland) with 18 unique points (Table 3.4.1). Each point was surveyed three times for a total of 129 point visits (the number of unique points multiplied by the number of visits) at Fort Larned NHS.

### 3.4.2 Results and discussion

During 2011, 864 birds of 45 species were counted at Fort Larned NHS (Table 3.4.2). The Baltimore oriole was the most commonly counted species (10%). House wren (8%), dickcissel (8%), mourning dove (7%), eastern meadowlark (6%), and American robin (6%) were also common. Four new species for the park were detected in 2011— cliff swallow, great-tailed grackle, scissortailed flycatcher, and white-breasted nuthatch.

Of the 45 species detected, eight are national or regional species of concern. Other prominent species at the park included brown-headed cow-



The white-breasted nuthatch (*Sitta carolinensis*) was one of four new species at Fort Larned NHS in 2011.

bird, cliff swallow, western meadowlark, redwinged blackbird, ring-necked pheasant, and orchard oriole. Although not new for the park, house finch, indigo bunting, and yellow warbler were detected for the first time in three years of point count surveys.

Table 3.4.1. Habitat type, number of points, and sampling dates for each transect or grid at Fort Larned NHS, 2011

Transect/Grid	Habitat class	Habitat type	# points	# visits	Visit 1	Visit 2	Visit 3
BU2	Grassland	Upland grassland	11	3	6/12	6/14	6/15
BU8	Grassland	Upland grassland	14	3	6/10	6/11	6/13
RIP	Riparian	Riparian woodland	18	3	6/9 - 6/11	6/10 - 6/13	6/12 - 6/14

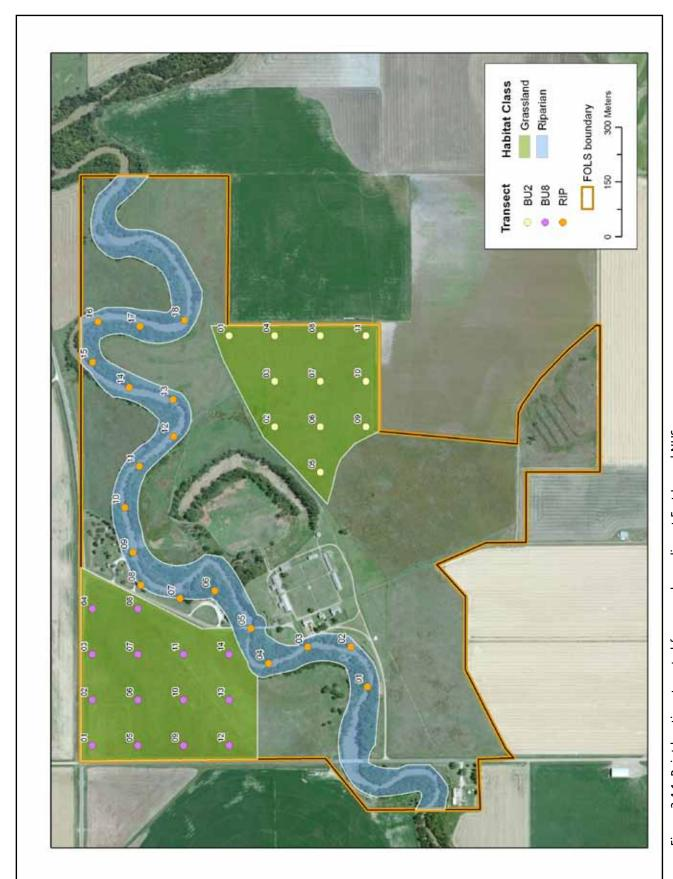


Figure 3.4.1. Point locations targeted for annual sampling at Fort Larned NHS.

Table 3.4.2. Number of birds detected of each species in each habitat class, Fort Larned NHS, 2011

Species	Habita	t class	# of bird	ds detected
Species	Grassland	Riparian		
Baltimore Oriole	14	69	83	10
House Wren	4	66	70	8
Dickcissel	54	11	65	8
Mourning Dove	12	49	61	7
Eastern Meadowlark	51	1	52	6
American Robin	12	36	48	6
Brown-headed Cowbird	22	13	35	4
Cliff Swallow	18	14	32	4
Western Meadowlark	32		32	4
Red-winged Blackbird	13	14	27	3
Ring-necked Pheasant	17	9	26	3
Orchard Oriole	8	17	25	3
Brown Thrasher		24	24	3
Barn Swallow	12	11	23	3
Blue Jay	8	14	22	3
Yellow-billed Cuckoo	3	14	17	2
Eastern Kingbird	10	5	15	2
Gray Catbird		15	15	2
Western Kingbird	15		15	2
Wood Duck		15	15	2
Northern Cardinal	2	12	14	2
Common Grackle	4	9	13	2
Red-headed Woodpecker	2	10	12	1
Wild Turkey	11		11	1
Grasshopper Sparrow	10		10	1
Eurasian Collared-Dove	2	6	8	1
Rose-breasted Grosbeak		8	8	1
White-breasted Nuthatch		7	7	1
Downy Woodpecker	2	4	6	1
Great Crested Flycatcher		6	6	1
Mallard	2	4	6	1
Killdeer	2	3	5	1
House Sparrow		4	4	0
Scissor-tailed Flycatcher	4		4	0
Warbling Vireo		4	4	0
European Starling		3	3	0
American Goldfinch		2	2	0
Red-tailed Hawk	1	1	2	0
Turkey Vulture	1	1	2	0
Yellow Warbler		2	2	0
Great-tailed Grackle		1	1	0

Table 3.4.2. Number of birds detected of each species in each habitat class, Fort Larned NHS, 2011, cont.

Charles	Habita	t class	# of birds detected		
Species	Grassland	Riparian	Total % of to  1 0 1 0 1 0 1 0 1 0 14 2 9 1 4 0 1 0	% of total	
House Finch		1	1	0	
Indigo Bunting		1	1	0	
Northern Flicker		1	1	0	
Red-bellied Woodpecker		1	1	0	
Unidentified Meadowlark	13	1	14	2	
Unidentified Bird		9	9	1	
Unidentified Woodpecker	1	3	4	0	
Unidentified Empidonax		1	1	0	
Total	362	502	864	100%	

### 3.5 Fort Union National Monument

### 3.5.1 2011 sampling

During May of 2011, we sampled three transects or grids at Fort Union NM (Figure 3.5.1). Each transect was in grassland habitat (shortgrass prairie) with 20 unique points each (Table 3.5.1). Each point was surveyed three times for a total of 180 point visits (the number of unique points multiplied by the number of visits) at Fort Union NM.

### 3.5.2 Results and discussion

During 2011, 719 birds of 35 species were counted at Fort Union NM (Table 3.5.2). Western meadowlark was once again the most abundant species, by far, occurring throughout the park; it accounted for 58% of birds counted. Other prominent species included: vesper sparrow (7%), primarily in the grassland habitat at the old fort transect; common raven (5%); red-winged blackbird (4%) along Wolf Creek; barn (3%) and cliff (1%) swallow in and around the staff residence area; and northern mockingbird (3%), detected primarily in the pine-juniper immediately adjacent to the old fort boundary, the riparian area along Wolf Creek, and at the visitor's center and staff residence area.

One ferruginous hawk, a new species for the park, was detected hunting at the old fort transect. Nine species, including ash-throated flycatcher, black-



Western meadowlark (*Sturnella neglecta*) was the most commonly detected species at Fort Union NM in 2011.

headed grosbeak, blue-gray gnatcatcher, Cassin's kingbird, juniper titmouse, northern flicker, pin-yon jay, spotted towhee, and western scrub jay, were found on or just outside of the old fort park boundary in pine-juniper habitat. A black-billed magpie was detected at the shortgrass-west transect near Wolf Creek for the first time in three years of point count surveys, and after being notably absent in 2010, at least three Cassin's sparrows were found northeast of the visitor's center.

Table 3.5.1. Habitat type, number of points, and sampling dates for each transect or grid at Fort Union NM, 2011

Transect/Grid	Habitat class	Habitat type	# points	# visits	Visit 1	Visit 2	Visit 3
OLD FORT	Grassland	Shortgrass prairie	20	3	5/22	5/23	5/26
SHORT_E	Grassland	Shortgrass prairie	20	3	5/18	5/20	5/24
SHORT_W	Grassland	Shortgrass prairie	20	3	5/19	5/20 - 5/21	5/25

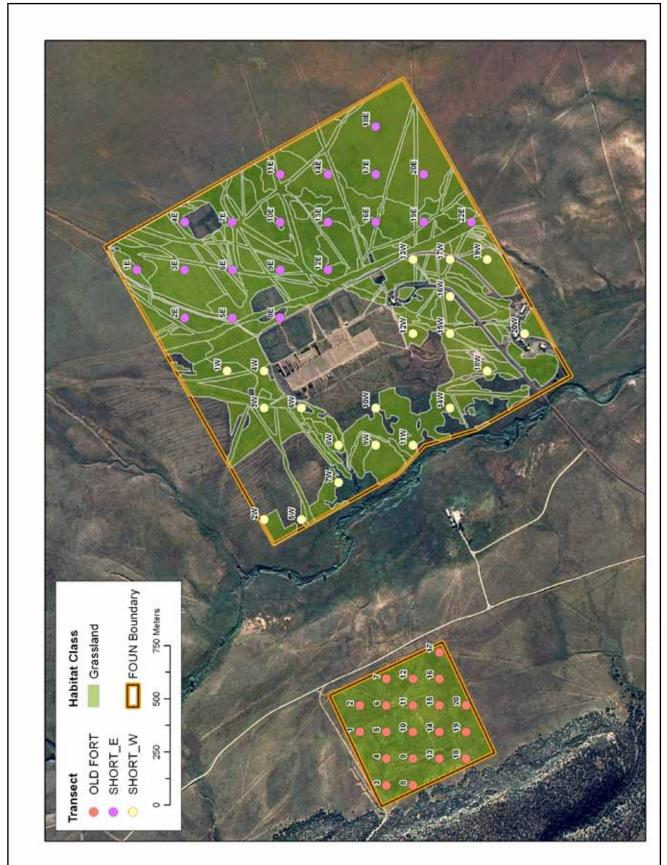


Figure 3.5.1. Point locations targeted for annual sampling at Fort Union NM.

Table 3.5.2. Number of birds detected of each species in each habitat class, Fort Union NM, 2011

	# of birds detected				
Species	Total (grassland habitat)	% of total			
Western Meadowlark	415	58			
Vesper Sparrow	49	7			
Common Raven	33	5			
Red-winged Blackbird	31	4			
Barn Swallow	22	3			
Cassin's Kingbird	21	3			
Northern Mockingbird	20	3			
Say's Phoebe	14	2			
Cliff Swallow	10	1			
Black-headed Grosbeak	9	1			
Mourning Dove	8	1			
Western Kingbird	8	1			
Mountain Bluebird	7	1			
Cassin's Sparrow	6	1			
Pinyon Jay	6	1			
Juniper Titmouse	5	1			
Lark Sparrow	5	1			
Canada Goose	4	1			
Horned Lark	4	1			
American Kestrel	3	0			
Ash-throated Flycatcher	3	0			
Eurasian Collared-Dove	3	0			
Northern Flicker	3	0			
Turkey Vulture	3	0			
Violet-green Swallow	3	0			
Spotted Towhee	2	0			
American Robin	1	0			
Black-billed Magpie	1	0			
Blue-gray Gnatcatcher	1	0			
Brown-headed Cowbird	1	0			
Bullock's Oriole	1	0			
Ferruginous Hawk	1	0			
Mallard	1	0			
Rock Wren	1	0			
Western Scrub-Jay	1	0			
Unidentified Swallow	5	1			
Unidentified Sparrow	4	1			
Unidentified Sparrow					

	# of birds detected				
Species	Total (grassland habitat)	% of total			
Unidentified Hummingbird	1	0			
Unidentified Kingbird	1	0			
Unidentified Woodpecker	1	0			
Total	719	100%			

# 3.6 Lake Meredith National Recreation Area

### 3.6.1 2011 sampling

During April and May of 2011, we sampled four transects/grids at Lake Meredith NRA (Figures 3.6.1-1, -2, -3, -4). Two transects were located in grassland habitat (upland grassland) with 19 unique points each, and two were located in riparian habitat (bottomland grassland and cottonwood bottom) with 19 unique points each (Table 3.6.1). Each point was surveyed three times for a total of 228 point visits (the number of unique points multiplied by the number of visits) at Lake Meredith NRA.

### 3.6.2 Results and discussion

During 2011, 956 birds of 60 species were counted at Lake Meredith NRA (Table 3.6.2). The most commonly counted species was Cassin's sparrow (17%), which occurred primarily at the honey mesquite transect. The count of Cassin's sparrow nearly doubled compared to 2010, possibly due to substantial regrowth of mesquite. Red-winged blackbird (9%), northern mockingbird (7%),

mourning dove (5%), and western kingbird (4%) were also common.

The park's diverse habitat, ranging from upland grassland to riparian canyon land and bottomland with a mix of grassland/savannah/wetland, attracts a high diversity of bird species. Red-winged blackbird was still abundant at the bottomland transect, despite extremely dry soil, along with many mourning dove, eastern meadowlark, Bull-ock's oriole, and western kingbird.

The cottonwood transect along Turkey Creek produced two of the three new park species detected in 2011, including a singing Say's phoebe and at least two singing, male black-throated sparrows. The other new species for the park was the clay-colored sparrow, passing through on migration, at the honey mesquite transect. Although not new species for the park, indigo bunting and Carolina chickadee, found at the cottonwood transect, had not been detected in point count surveys since they were initiated in 2009. A group of three olive-sided flycatchers, one singing, represents the third consecutive season that this species has been detected on Turkey Creek.

Table 3.6.1. Habitat type, number of points, and sampling dates for each transect or grid at Lake Meredith NRA, 2011

Transect/Grid	Habitat class	Habitat type	# points	# visits	Visit 1	Visit 2	Visit 3
воттом	Riparian	Bottomland grassland	19	3	5/14	5/15	5/16
CWOOD	Riparian	Cottonwood bottom	19	3	5/10	5/10	5/12
HONEY	Grassland	Upland grassland	19	3	4/29 - 4/30	5/3	5/7
UPLAND	Grassland	Upland grassland	19	3	5/2 - 5/3	5/4 to 5/5	5/5 - 5/7



Cassin's sparrow (Peucaea cassinii) was the most commonly detected species at Lake Meredith NRA in 2011.

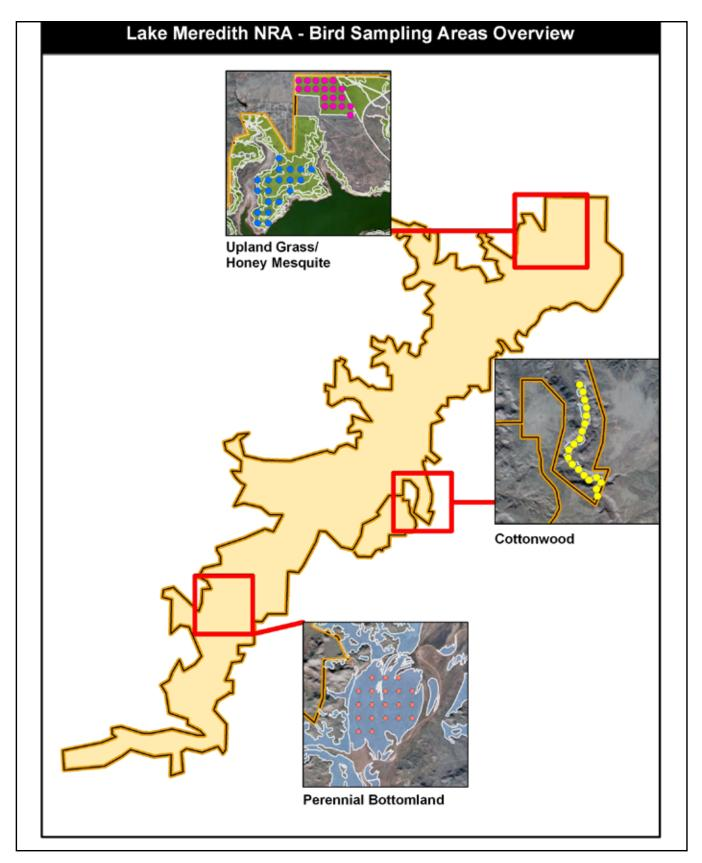


Figure 3.6.1-1. Bird sampling areas at Lake Meredith NRA.



Figure 3.6.1-2. Point locations targeted for annual sampling at Lake Meredith NRA, Upland Grass/Honey Mesquite.




Figure 3.6.1-3. Point locations targeted for annual sampling at Lake Meredith NRA, Pernnial Bottomland.

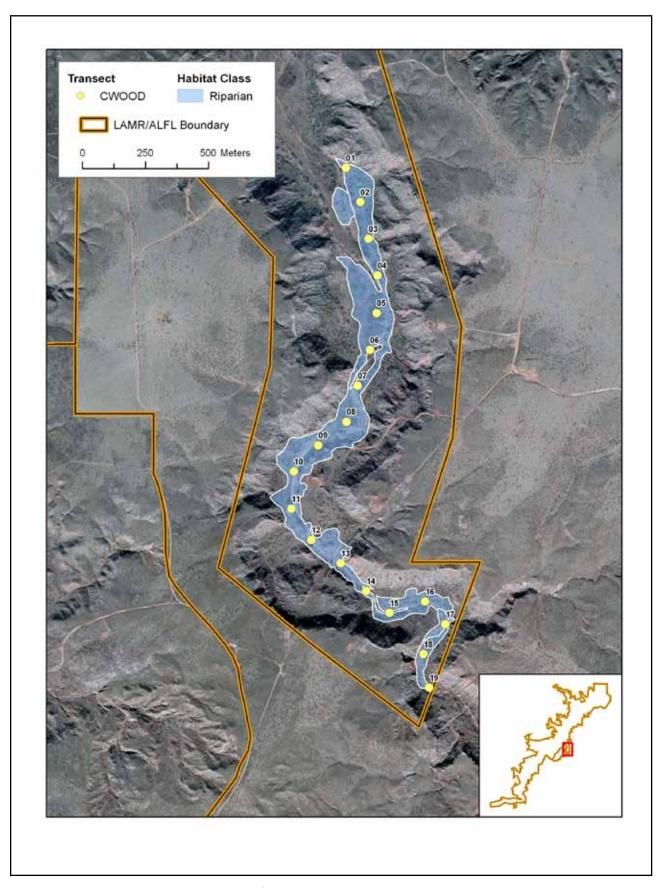


Figure 3.6.1-4. Point locations targeted for annual sampling at Lake Meredith NRA, Cottonwood.

Table 3.6.2. Number of birds detected of each species in each habitat class, Lake Meredith NRA, 2011

Chasina	Habita	# of bird	ls detected	
Species	Grassland	Riparian	Total	% of total
Cassin's Sparrow	164	2	166	17
Red-winged Blackbird	1	83	84	9
Northern Mockingbird	28	39	67	7
Mourning Dove	11	33	44	5
Western Kingbird	28	7	35	4
Eastern Meadowlark		32	32	3
Northern Cardinal	2	30	32	3
Bullock's Oriole	2	28	30	3
Lark Bunting		25	25	3
Orchard Oriole		23	23	2
Bewick's Wren	1	21	22	2
Dickcissel		21	21	2
Ash-throated Flycatcher		19	19	2
Common Grackle	12	7	19	2
Rock Wren	8	11	19	2
Northern Flicker		18	18	2
Mississippi Kite		17	17	2
Northern Bobwhite	12	5	17	2
Painted Bunting	6	11	17	2
Turkey Vulture	6	11	17	2
Western Meadowlark	17		17	2
Barn Swallow	14		14	1
Red-headed Woodpecker		14	14	1
Field Sparrow		13	13	1
American Kestrel	2	9	11	1
Scissor-tailed Flycatcher	8	3	11	1
Red-bellied Woodpecker		10	10	1
Blue Grosbeak	3	6	9	1
Ruddy Duck	9		9	1
Common Yellowthroat		8	8	1
Blue Jay		7	7	1
Killdeer	6	1	7	1
Rufous-crowned Sparrow		6	6	1
Black-throated Sparrow		5	5	1
Blue-winged Teal	5		5	1
Eurasian Collared-Dove	4	1	5	1
Great Horned Owl	2	3	5	1
Vesper Sparrow	5		5	1
	4		4	0
Clay-colored Sparrow Greater Roadrunner		 2		
	1	3	4	0
Yellow Warbler		4	4	0

Table 3.6.2. Number of birds detected of each species in each habitat class, Lake Meredith NRA, 2011, cont.

	Habita	t class	# of birds detected		
Species	Grassland	Riparian	Total	% of total	
Cliff Swallow	1	2	3	0	
European Starling		3	3	0	
Indigo Bunting		3	3	0	
Olive-sided Flycatcher		3	3	0	
American Avocet	2		2	0	
Canyon Wren		2	2	0	
Cooper's Hawk		2	2	0	
Grasshopper Sparrow	2		2	0	
Mallard	2		2	0	
Red-tailed Hawk		2	2	0	
White-crowned Sparrow	2		2	0	
Willow Flycatcher		2	2	0	
Yellow-rumped Warbler	2		2	0	
Brown-headed Cowbird		1	1	0	
Carolina Chickadee		1	1	0	
Ring-necked Pheasant	1		1	0	
Say's Phoebe		1	1	0	
Summer Tanager		1	1	0	
White-breasted Nuthatch		1	1	0	
Unknown Woodpecker	2	5	7	1	
Unknown Bird	3	3	6	1	
Unknown Sparrow	3		3	0	
Unknown Gull	2		2	0	
Unknown Buteo	1		1	0	
Unknown Flycatcher		1	1	0	
Unknown Meadowlark		1	1	0	
Unknown Oriole		1	1	0	
Unknown Thrush		1	1	0	
Total	384	572	956	100%	

# 3.7 Lyndon B. Johnson National Historical Park

### 3.7.1 2011 sampling

During April of 2011, we sampled two transects or grids at Lyndon B. Johnson NHP (Figure 3.7.1-1, -2, -3). One transect was in riparian habitat (bottomland grassland) with 17 unique points. The other transect was in grassland (upland grassland) habitat with six unique points (Table 3.7.1). Each point was surveyed three times for a total of 69 point visits (the number of unique points multiplied by the number of visits) at the park.

### 3.7.2 Results and discussion

During 2011, 466 birds of 32 species were counted at Lyndon B. Johnson NHP (Table 3.7.2). Northern cardinal was the most commonly counted species (15%). Black-crested titmouse (12%),

red-winged blackbird (11%), black vulture (6%), Carolina wren (6%), and scissor-tailed flycatcher (6%) were also common. No new species were recorded at the park in 2011.

Prominent species worth noting include scissortailed flycatcher and Bewick's wren at the riparian ranch transect, and black vulture, Carolina wren, and mourning dove at both transects. Notably absent was the large breeding colony of cliff swallow under the Pedernales River bridge on the east side of the ranch transect. Several interesting detections at the ranch transect included Bullock's and orchard oriole, at least two apparent pairs of lark sparrows, and for the second consecutive year, an eastern phoebe nest with nestlings in the guard booth on the road to the White House. A singing field sparrow, at the restoration transect, represents the first detection of this species in three years of point count surveys.

Table 3.7.1. Habitat type, number of points, and sampling dates for each transect or grid at Lyndon B. Johnson NHP, 2011

Transect/Grid	Habitat class	Habitat type	# points	# visits	Visit 1	Visit 2	Visit 3
RANCH	Riparian	Bottomland grassland	17	3	4/26/2011	4/27/2011	4/28/2011
RESTORATION	Grassland	Upland grassland	6	3	4/26/2011	4/27/2011	4/28/2011



Lark sparrow (Chondestes grammacus) was one of the more commonly detected species at Lyndon B. Johnson NHP in 2011.

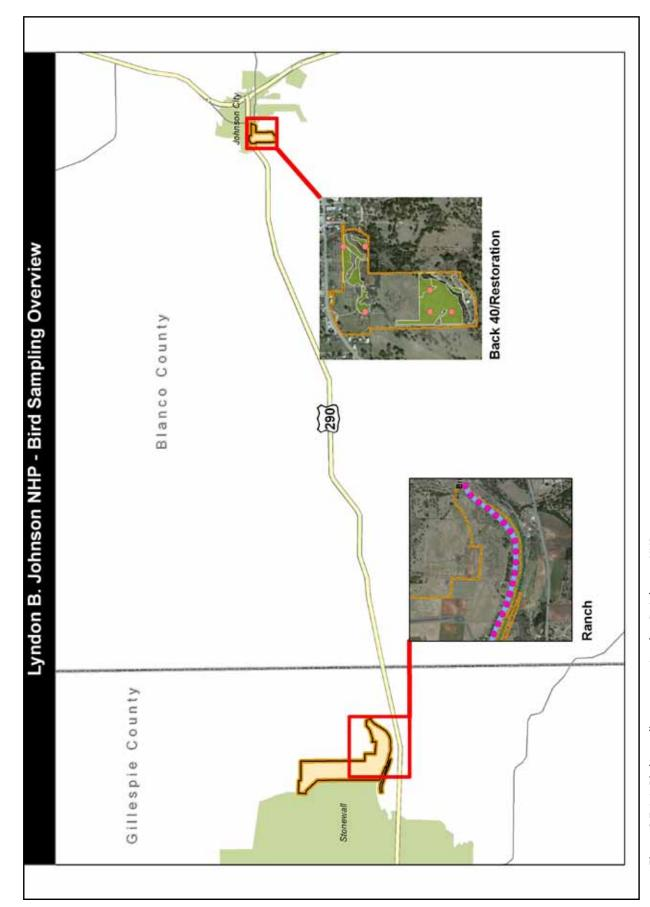


Figure 3.7.1-1. Bird sampling areas at Lyndon B. Johnson NHP.

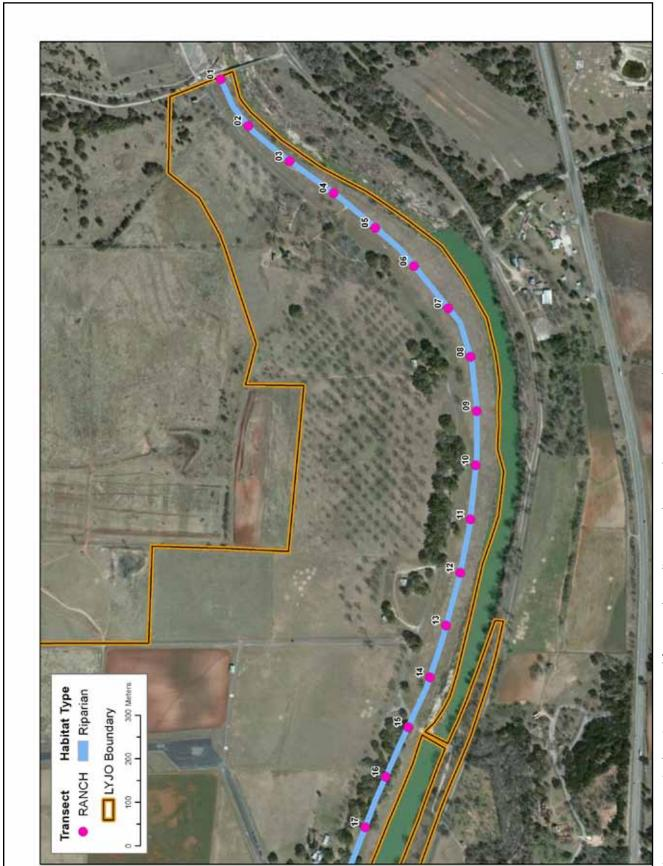


Figure 3.7.1-2. Point locations targeted for annual sampling at Lyndon B. Johnson NHP, Ranch,



Figure 3.7.1-3. Point locations targeted for annual sampling at Lyndon B. Johnson NHP, Back 40/Restoration.

Table 3.7.2. Number of birds detected of each species in each habitat class, Lyndon B. Johnson NHP, 2011

Cuaria	Habita	at class	# of birds detected		
Species	Grassland	Riparian	Total	% of total	
Northern Cardinal	26	46	72	15	
Black-crested Titmouse	15	40	55	12	
Red-winged Blackbird		53	53	11	
Black Vulture	15	13	28	6	
Carolina Wren	15	13	28	6	
Scissor-tailed Flycatcher	1	27	28	6	
Bewick's Wren	3	24	27	6	
Mourning Dove	8	19	27	6	
Lark Sparrow		22	22	5	
Orchard Oriole		17	17	4	
Northern Mockingbird	12	4	16	3	
Barn Swallow	1	11	12	3	
Brown-headed Cowbird		12	12	3	
Eastern Phoebe	4	7	11	2	
Western Kingbird	1	9	10	2	
White-winged Dove	7		7	2	
Ladder-backed Woodpecker		6	6	1	
Cattle Egret		4	4	1	
Double-crested Cormorant		4	4	1	
Common Grackle		3	3	1	
Summer Tanager		3	3	1	
Turkey Vulture		3	3	1	
Blue Jay	2		2	0	
Carolina Chickadee		2	2	0	
Field Sparrow	2		2	0	
Great Crested Flycatcher		2	2	0	
Yellow-billed Cuckoo		2	2	0	
Bullock's Oriole		1	1	0	
Cliff Swallow		1	1	0	
Great Blue Heron		1	1	0	
Great-tailed Grackle	1		1	0	
Green Heron		1	1	0	
Unidentified Bird	1	1	2	0	
Unidentified Oriole		1	1	0	
Total	114	352	466	100%	

# 3.8 Pecos National Historical Park

## 3.8.1 2011 sampling

During May and June of 2011, we sampled six transects or grids at Pecos NHP (Figures 3.8.1). Not all points targeted for sampling were sampled in 2011 due to logistical constraints. Four transects were in the grassland habitat class (shortgrass prairie) with 6 to 18 unique points each. Two transects were in the riparian habitat class (cottonwood bottom) with 11 and 18 unique points each (Table 3.8.1). Most points were surveyed three times for a total of 224 point visits (the number of unique points multiplied by the number of visits) at Pecos NHP in 2011 (compared to 270 point visits in 2010).



During 2011, 1,333 birds of 68 species were counted at Pecos NHP (Table 3.8.2). This was the second highest species diversity in the SOPN in 2011. Species counted in the highest numbers were Cassin's kingbird (11%), lark sparrow (8%), northern mockingbird (6%), mourning



Pinyon jay (*Gymnorhinus cyanocephalus*) was one of the most commonly counted species at Pecos NHP in 2011.

dove (5%), pinyon jay (5%), and western scrubjay (4%). Other prominent species were spotted towhee, black-head grosbeak, common raven, and western wood-pewee. A pair of Clark's nutcracker, at least one calling ladder-backed woodpecker, and one calling red-bellied woodpecker, were all detected at the Glorieta transect. These three species, and a ruby-crowned kinglet at the river transect, represent new species for the park.

Table 3.8.1. Habitat type, number of points, and sampling dates for each transect or grid at Pecos NHP, 2011

Transect/Grid	Habitat class	Habitat type	# points	# visits	Visit 1	Visit 2	Visit 3
GLORIETA	Riparian	Cottonwood bottom	18	3	6/2	6/3	6/5
PECOS	Riparian	Cottonwood bottom	11	3	6/17	6/18	6/19
UNIT 3	Grassland	Shortgrass prairie	11	2	na	6/17 - 6/23	6/25
UNIT 6	Grassland	Shortgrass prairie	18	3	6/6	6/7	6/8
UNIT 17	Grassland	Shortgrass prairie	14	3	5/27	6/1	6/4
UNIT 19	Grassland	Shortgrass prairie	6	3	5/27	6/1	6/4

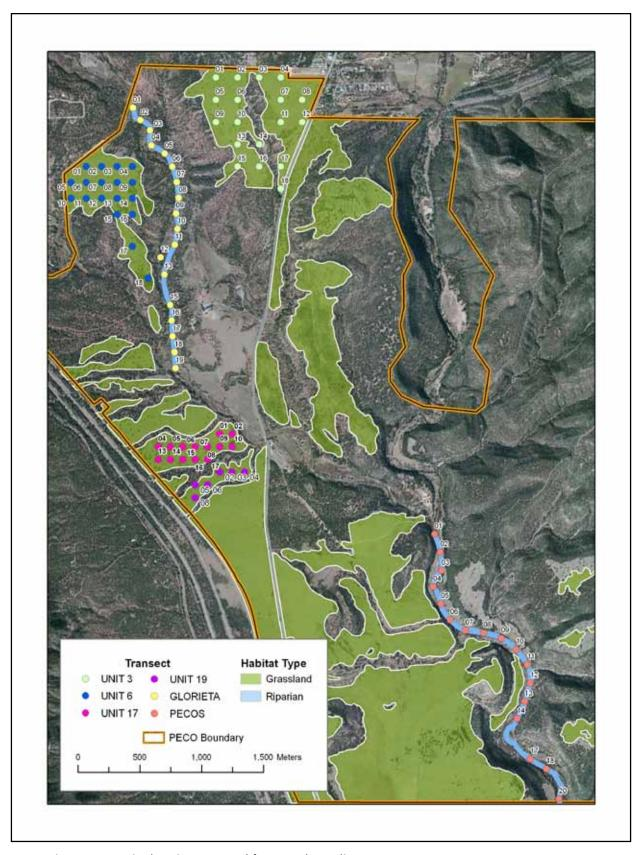


Figure 3.8.1. Point locations targeted for annual sampling at Pecos NHP.

Table 3.8.2. Number of birds detected of each species in each habitat class, Pecos NHP, 2011

Species	Habitat	# of birds detected		
_	Grassland	Riparian	Total	% of total
Cassin's Kingbird	129	16	145	11
Lark Sparrow	97	4	101	8
Northern Mockingbird	57	23	80	6
Mourning Dove	42	24	66	5
Pinyon Jay	59	4	63	5
Western Scrub-Jay	21	37	58	4
Black-headed Grosbeak	17	39	56	4
Spotted Towhee	8	47	55	4
Western Meadowlark	48	7	55	4
Northern Rough-winged Swallow	21	33	54	4
Western Wood-Pewee	27	26	53	4
Common Raven	37	14	51	4
Violet-green Swallow	9	31	40	3
Red-winged Blackbird		28	28	2
Juniper Titmouse	7	21	28	2
Chipping Sparrow	22	5	27	2
Mallard		20	20	2
Song Sparrow		18	18	1
American Robin	3	14	17	1
Brown-headed Cowbird		16	16	1
Hepatic Tanager	15		15	1
Common Yellowthroat		14	14	1
Say's Phoebe	11	3	14	1
Western Bluebird	5	7	12	1
Yellow Warbler		12	12	1
Black Phoebe		11	11	1
Brewer's Blackbird	1	10	11	1
Ash-throated Flycatcher	1	9	10	1
Turkey Vulture	6	4	10	1
Black-chinned Hummingbird	1	8	9	1
Bullock's Oriole		9	9	1
Lesser Goldfinch	1	8	9	1
Plumbeous Vireo	7	2	9	1
Spotted Sandpiper		9	9	1
Barn Swallow	6	2	8	1
Mountain Bluebird	7	1	8	1
Western Kingbird	7		7	1
American Crow	4	2	6	0
Cliff Swallow	5	1	6	0
Common Nighthawk	4	2	6	0
Mountain Chickadee	3	3	6	0

Table 3.8.2. Number of birds detected of each species in each habitat class, Pecos NHP, 2011, cont.

Species	Habitat	# of birds detected		
•	Grassland	Riparian	Total	% of total
Vesper Sparrow		6	6	0
Western Tanager		6	6	0
Yellow-breasted Chat		6	6	0
Great Blue Heron		5	5	0
Ladder-backed Woodpecker	2	3	5	0
Canyon Towhee	1	3	4	0
Northern Flicker	1	3	4	0
Pine Siskin	4		4	0
White-breasted Nuthatch	4		4	0
Black-throated Gray Warbler		3	3	0
Blue Grosbeak		3	3	0
Gray Vireo	2	1	3	0
Bewick's Wren		2	2	0
Bushtit		2	2	0
Clark's Nutcracker		2	2	0
Eurasian Collared-Dove	1	1	2	0
Gray Flycatcher		2	2	0
Hairy Woodpecker	2		2	0
Rock Wren		2	2	0
Yellow-rumped Warbler		2	2	0
Gray Catbird	1		1	0
Green-tailed Towhee		1	1	0
Red Crossbill		1	1	0
Red-bellied Woodpecker		1	1	0
Red-tailed Hawk		1	1	0
Ruby-crowned Kinglet		1	1	0
White-winged Dove	1		1	0
Unidentified Bird	4	5	9	1
Unidentified Hummingbird	3	5	8	1
Unidentified Swallow	1	2	3	0
Unidentified Sparrow	2		2	0
Unidentified Empidonax		1	1	0
Unidentified Hawk		1	1	0
Unidentified Woodpecker		1	1	0
Total	717	616	1,333	100%

# 3.9 Sand Creek Massacre National Historic Site

### 3.9.1 2011 sampling

During June of 2011, we sampled three transects or grids at Sand Creek Massacre NHS (Figure 3.9.1). Two transects were in grassland habitat (shortgrass prairie) with 20 unique points each, and one transect was in riparian habitat (cottonwood bottom) with 16 unique points (Table 3.9.1). Each point was surveyed three times for a total of 168 point visits (the number of unique points multiplied by the number of visits) at Sand Creek Massacre NHS.

#### 3.9.2 Results and discussion

During 2011, 1,555 birds of 39 species were counted at Sand Creek Massacre NHS (Table 3.9.2). Western meadowlark, the most commonly detected species in the park (27%), was noted throughout the park, particularly in the sand sage

and upland grassland. Mourning dove (15%), Cassin's sparrow (12%), western kingbird (10%), and horned lark (6%) were also common. No new species were detected in 2011.

Cassin's sparrow was found at both grassland transects, but was more common in the sand sage. Though grasshopper sparrow was still common at the sand sage and upland grassland transects, the total count was considerably less than in 2010. Notable bird species found in the riparian cottonwood included mourning dove, western kingbird, and three species of orioles – Baltimore, Bullock's, and orchard. Other interesting birds detected included common yellowthroat, warbling vireo, yellow-billed cuckoo, one dickcissel, and one singing eastern bluebird. Burrowing owl and mountain plover, detected in the prairie dog colony at the upland grassland transect in the 2009 point count survey, were absent for the second consecutive year. No prairie dogs were present during the 2010 and 2011 point count surveys.

Table 3.9.1. Habitat type, number of points, and sampling dates for each transect or grid at Sand Creek Massacre NHS, 2011

Transect/Grid	<b>Habitat class</b>	Habitat type	# points	# visits	Visit 1	Visit 2	Visit 3
COTTONWOOD	Riparian	Cottonwood bottom	16	3	6/18	6/20	6/20 - 6/21
UPLAND GRASS	Grassland	Shortgrass prairie	20	3	6/17 - 6/23	6/19 - 6/24	6/20 - 6/25
UPLAND SAGE	Grassland	Shortgrass prairie	20	3	6/17	6/19	6/23



Horned lark (*Eremophila alpestris*) was a common species at Sand Creek Massacre NHS in 2011.



Figure 3.9.1. Point locations targeted for annual sampling at Sand Creek Massacre NHS.

Table 3.9.2. Number of birds detected of each species in each habitat class, Sand Creek Massacre NHS, 2011

Species	Habita	t class	# of birds detected		
Species	Grassland Riparian		Total	% of tota	
Western Meadowlark	385	42	427	27	
Mourning Dove	41	196	237	15	
Cassin's Sparrow	189	4	193	12	
Western Kingbird	27	129	156	10	
Horned Lark	92		92	6	
Bullock's Oriole	21	48	69	4	
House Wren		48	48	3	
Northern Mockingbird	3	39	42	3	
Grasshopper Sparrow	38		38	2	
Lark Sparrow	16	20	36	2	
Ring-necked Pheasant	26	2	28	2	
Orchard Oriole	1	26	27	2	
Brown-headed Cowbird	16	2	18	1	
Common Grackle	5	13	18	1	
Red-winged Blackbird	16	2	18	1	
Common Nighthawk	13	2	15	1	
Red-headed Woodpecker	1	12	13	1	
Northern Flicker	1	7	8	1	
Downy Woodpecker		6	6	0	
Eastern Kingbird	2	4	6	0	
Yellow Warbler		6	6	0	
Blue Grosbeak		5	5	0	
Warbling Vireo		5	5	0	
Western Wood-Pewee		5	5	0	
Blue Jay	1	3	4	0	
Red-tailed Hawk	2	2	4	0	
Swainson's Hawk	4		4	0	
Baltimore Oriole	<u></u>	3	3	0	
Common Yellowthroat	3		3	0	
Great Blue Heron	3		3	0	
European Starling		2	2	0	
Killdeer	2		2	0	
Yellow-billed Cuckoo		2	2	0	
Barn Swallow	1		1	0	
Dickcissel	1		1	0	
Eastern Bluebird	1		1	0	
Eurasian Collared-Dove	1		1	0	
Great Horned Owl		1	1	0	
Say's Phoebe		1	1	0	
Unidentified Oriole	2	1	3	0	
Unidentified Buteo	1		1	0	

Table 3.9.2. Number of birds detected of each species in each habitat class, Sand Creek Massacre NHS, 2011, cont.

Caralas	Habita	t class	# of birds detected		
Species	Grassland	Riparian	Total	% of total	
Unidentified Sparrow	1		1	0	
Unidentified Woodpecker		1	1	0	
Total	916	639	1,555	100%	

# 3.10 Washita Battlefield National Historic Site

### 3.10.1 2011 sampling

During May of 2011, we sampled two transects/ grids at Washita Battlefield NHS (Figure 3.10.1). Not all points targeted for sampling were sampled in 2011 due to logistical constraints. Both transects were in grassland habitat, bottomland grassland and upland grassland, with 16 and 19 unique points, respectively (Table 3.10.1). Most points were surveyed three times for a total of 105 point visits (the number of unique points multiplied by the number of visits) at Washita Battlefield NHS (compared to 111 point visits in 2010).

### 3.10.2 Results and discussion

During 2011, 1,458 birds of 60 species were counted at Washita Battlefield NHS (Table 3.10.2). The occurrence of a nice mix of grassland and savannah/woodland bird species on WABA is a reflection of the diverse habitat. Dickcissel was the most commonly counted species (17%), and its total count was nearly triple the count recorded in 2010. Other common species were barn swallow (15%), eastern meadowlark (11%), northern bobwhite (5%), Cassin's sparrow (5%), and northern cardinal (4%). Three species of wrens (Bewick's, Carolina, and house) and six species of sparrows (e.g., Cassin's, field, lark, and grasshopper) were detected. The other two species of sparrow, clay-colored and Savannah, were passing through on migration.

Five new species for the park were found during surveys, including tufted titmouse, western



Dickcissel (*Spiza americana*), the most commonly counted species at Washita Battlefield NHS in 2011.

meadowlark, lesser goldfinch, great egret, and cedar waxwing (passing through on migration). Although not a new species for the park, belted kingfisher was detected for the first time in three years of point count surveys.

Table 3.10.1. Habitat type, number of points, and sampling dates for each transect or grid at Washita Battlefield NHS, 2011

Transect/Grid	Habitat class	Habitat type	# points	# visits	Visit 1	Visit 2	Visit 3
RESTORATION	Grassland	Bottomland grassland	16	3	5/21	5/22	5/23
UPLAND	Grassland	Upland grassland	19	3	5/21	5/22	5/23

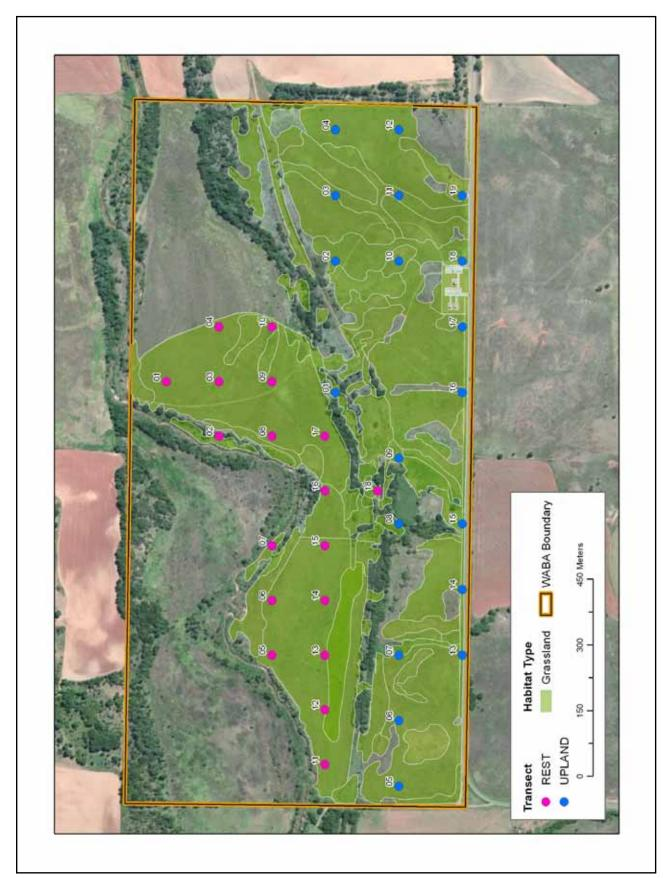


Figure 3.10.1. Point locations targeted for annual sampling at Washita Battlefield NHS.

Table 3.10.2. Number of birds detected of each species in each habitat class, Washita Battlefield NHS, 2011

	# of birds detected			
Species	Total (grassland habitat)	% of total		
Dickcissel	244	17		
Barn Swallow	215	15		
Eastern Meadowlark	159	11		
Northern Bobwhite	80	5		
Cassin's Sparrow	66	5		
Northern Cardinal	54	4		
Brown-headed Cowbird	50	3		
Mourning Dove	50	3		
Field Sparrow	49	3		
Red-bellied Woodpecker	36	2		
Carolina Chickadee	28	2		
Mississippi Kite	28	2		
Painted Bunting	27	2		
American Crow	26	2		
Carolina Wren	26	2		
Northern Mockingbird	25	2		
Western Meadowlark	23	2		
Turkey Vulture	22	2		
Blue Grosbeak	20	1		
Blue-gray Gnatcatcher	19	1		
Common Grackle	18	1		
Great-tailed Grackle	17	1		
Cedar Waxwing	15	1		
Scissor-tailed Flycatcher	13	1		
Yellow-billed Cuckoo	12	1		
Downy Woodpecker	10	1		
Grasshopper Sparrow	9	1		
Lark Sparrow	9	1		
Bewick's Wren	8	1		
Belted Kingfisher	7	0		
American Goldfinch	6	0		
Purple Martin	6	0		
Red-tailed Hawk	6	0		
Cliff Swallow	5	0		
Common Yellowthroat	5	0		
Great Crested Flycatcher	4	0		
Red-headed Woodpecker	4	0		
Tufted Titmouse	4	0		
Eastern Bluebird	3	0		
Great Blue Heron	3	0		
Northern Flicker	3	0		

	# of birds detected			
Species	Total (grassland habitat)	% of total		
Savannah Sparrow	3	0		
Chimney Swift	2	0		
Clay-colored Sparrow	2	0		
Dark-eyed Junco	2	0		
Eastern Phoebe	2	0		
Green Heron	2	0		
House Wren	2	0		
Killdeer	2	0		
Lesser Goldfinch	2	0		
Red-winged Blackbird	2	0		
Ruby-throated Hummingbird	2	0		
Wild Turkey	2	0		
Yellow-rumped Warbler	2	0		
Brown Thrasher	1	0		
Bullock's Oriole	1	0		
Great Egret	1	0		
Hairy Woodpecker	1	0		
Western Kingbird	1	0		
Yellow Warbler	1	0		
Unidentified Woodpecker	8	1		
Unidentified Hummingbird	3	0		
Total	1,458	100%		

# **4 Literature Cited**

- Alcock, J. 2005. Animal behavior: An evolutionary approach. Sunderland, Ma.: Sinauer Associates.
- Barrows, C. W., M. B. Swartz, W. L. Hodges, M. F. Allen, J. T. Rotenberry, B. L. Li, T. A. Scott, and X. W. Chen. 2005. A framework for monitoring multiple-species conservation plans. Journal of Wildlife Management 69:1333–1345.
- Bennetts, R.E., B.F. Powell, A. D. Flesch, D. Angell, K. Beaupré, and W. L. Halvorson. 2012 (in review). Landbird monitoring protocol for the Sonoran Desert, Southern Plains, and Chihuahuan Desert Networks. Version 1.00. Natural Resource Report NPS/SOPN/NRTR-2012/XXX. National Park Service, Fort Collins, Colorado.
- Bibby, C. J., N. D. Burgess, D. A. Hill, and S. Mustoe. 2000. Bird census techniques. Second ed. London: Academic Press.
- Bryce, S. A., R. M. Hughes, and P. R. Kaufmann. 2002. Development of a bird integrity index: Using bird assemblages as indicators of riparian condition. Environmental Management 30:294–310.
- Buckland, S. T., D. R. Anderson, K. P. Burnham, J. L. Laake, D. L. Borchers, and L. Thomas. 2001. Introduction to distance sampling: Estimating abundance of biological populations. Oxford, U.K.: Oxford University Press.
- Burnham, K. P., D. R. Anderson, and J. L. Laake. 1980. Estimation of density from line transect sampling of biological populations. Wildlife Monographs, no. 72.
- Canterbury, G. E., T. E. Martin, D. R. Petit, L. J. Petit, and D. F. Bradford. 2000. Bird communities and habitat as ecological indicators of forest condition in regional monitoring. Conservation Biology 14:544–558.
- Dale, V. H., and S. C. Beyeler. 2001. Challenges in the development and use of ecological indicators. Ecological Indicators 1:3–10.
- Diefenbach, D. R., D. W. Brauning, and J. A. Mattice. 2003. Variability in grassland bird counts related to observer differences and species detection rates. Auk 120:1168–1179.
- Field, S. A., A. J. Tyre, and H. P. Possingham. 2005. Optimizing allocation of monitoring

- effort under economic and observational constraints. Journal of Wildlife Management 69:473–482.
- Holmes, R. T., and T. W. Sherry. 2001. Thirtyyear bird population trends in an unfragmented temperate deciduous forest: Importance of habitat change. Auk 118:589–609.
- Hutto, R. L. 1985. Habitat selection by nonbreeding, migratory, land birds. Pages 455–476 in M. L. Cody, ed., Habitat selection in birds. Orlando, Fla.: Academic Press.
- Krueper, D., J. Bart, and T. D. Rich. 2003. Response of vegetation and breeding birds to the removal of cattle on the San Pedro River, Arizona (USA). Conservation Biology 17:607–615.
- MacKenzie, D. I., J. D. Nichols, J. A. Royle, K. H. Pollock, L. L. Bailey, and J. E. Hines. 2006. Occupancy estimation and modeling: Inferring patterns and dynamics of species. Burlington, Ma.: Elsevier Press.
- MacKenzie, D. I., J. D. Nichols, J. E. Hines, M. G. Knutson, and A. B. Franklin. 2003. Estimating site occupancy, colonization, and local extinction when a species is detected imperfectly. Ecology 84:2200–2207.
- Manley, P. N., W. J. Zielinski, M. D. Schlesinger, and S. R. Mori. 2004. Evaluation of a multiple-species approach to monitoring species at the ecoregional scale. Ecological Applications 14:296–310.
- National Park Service (NPS). 1992. NPS-75: Natural resources inventory and monitoring guidelines. U.S. Department of Interior, Washington, D.C.
- NPS, Southern Plains Inventory and Monitoring Network (SOPN). 2008. Southern Plains Network Vital Signs Monitoring Plan. Natural Resource Report NPS/SOPN/NRR-2008/028. National Park Service, Fort Collins, Colorado.
- Powell, B. F., A. D. Flesch, T. Mau-Crimmins, D. Angell, K. Beaupre, and W. L. Halvorson. 2007. Landbird monitoring protocol for the Sonoran Desert Network. Version 1.02. Unpublished protocol to the National Park Service, Sonoran Desert Network Inventory and Monitoring Program, Tucson, Az.

- Reynolds, R. T., J. M. Scott, and R. A. Nussbaum. 1980. A variable circular-plot method for estimating bird numbers. Condor 82:309–313.
- Ringold, P. L., J. Alegria, R. L. Czaplewski, B. S. Mulder, T. Tolle, and K. Burnett. 1996. Adaptive monitoring design for ecosystem management. Ecological Applications 6:745–747.
- Sekercioglu, C. H. 2002. Impacts of birdwatching on human and avian communities. Environmental Conservation 29:282–289.
- Stevens, L. E., and B. D. Gold. 2003. Monitoring for adaptive management of the Colorado River Ecosystem in Glen and Grand canyons. Pages 101–134 in D. E. Busch and J. C. Trexler, eds., Monitoring ecosystems:

- Interdisciplinary approaches for evaluating ecoregional initiatives. Washington, D.C.: Island Press.
- Thomas, L., J. L. Laake, S. Strindberg, F. F. C. Marques, S. T. Buckland, D. L. Borchers, D. R. Anderson, K. P. Burnham, S. L. Pollard J. H. Hedley, J. R. B. Bishop, and T. A. Marques. 2005. Distance 5.0. Release Beta 5. Research unit for wildlife population assessment, University of St. Andrews, U.K. http://www.ruspa.st-and.ac.uk/distance.
- Wiens, J. A. 1985. Habitat selection in variable environments: Shrub-steppe birds. Pages 191–226 *in* M. L. Cody, ed., Habitat selection in birds. Orlando, Fl.: Academic Press.



### National Park Service U.S. Department of the Interior



**Natural Resource Stewardship and Science** 

1201 Oak Ridge Drive, Suite 150 Fort Collins, Colorado 80525

www.nature.nps.gov